NOTICE!!

These documents have been scanned!

Do not place un-scanned documents beneath this notice!

Do not remove this notice from this file!

GPO Jacket No. 560-102
Print Order 61540
Rise Business Services, LLC
Job=AZ15 5/10/2019



Box Number= AZ15036



Claim Begin-End: AMC425238-AMC425241

1 Initial Receipt



Arma 424955

AML 425238

Receipt

United States Department of the Interior Bureau of Land Management

LANDS/RECREATION & PLANNING ONE N CENTRAL AVE PHOENIX, AZ 85004 -2203 Phone: 602-417-9200

No:

3038129

Transaction #: 3128674
Date of Transaction: 05/21/2014

CUSTOMER:

VULTURE PEAK GOLD INC
3370 N HAYDEN RD
STE 123-515
SCOTTSDALE, AZ 85251-6632 US

Amended: Anc 424957 - 424960
Amc 425239 - 425241

ENTERED INTO COMPUTER

D. ALL 7

BY: BB Amendments placed

on try of each original location Notice. parent

LINE #	QTY	DESCRIPTION	REMARKS	UNIT PRICE	TOTAL
1	1.00	LOCATABLE MINERALS / MINING CLAIMS- NOT NEW-UNADJUD,ONE AUTH NO. ONLY / MINING CLAIM MONEY RECEIVED CASES: AMC425240/\$70.00	AMEND/7	- n/a -	70.00
	TOTAL: \$70.00				

	PAYMENT INFORMATION						
NOTE: It	NOTE: Items will appear on credit card statement as "Bureau of Land Mgmt CO".						
1	AMOUNT: 70.00 POSTMARKED: N/A						
	TYPE:	CREDIT CARD	RECEIVED:	05/21/2014			
	NAME:	VULTURE PEAK GOLD INC 3370 N HAYDEN RD STE 123-515 SCOTTSDALE AZ 85251-6632 US					
	CARD NO:	XXXXXXXXXXXX5982	AUTH CODE:	511264			
	NAME ON CARD:	MICHAEL R SMITH					
	EXPIRES:	12/2016					
	SIGNATURE:	,					

	REMARKS	
OFFICE: 480.946.0199		

This receipt was generated by the automated BLM Collections and Billing System and is a paper representation of a portion of the official electronic record contained therein.

United States Department of the Interior | E | E

Bureau of Land Management LANDS/RECREATION & PLANNING NOV 0 5 20/3

ONE N CENTRAL AVE PHOENIX, AZ 85004 -2203

Phone: 602-417-9200

Receipt

2896407

Transaction #: 2982952

Date of Transaction: 10/25/2013

CUSTOMER:

VULTURE PEAK GOLD INC

3370 N HAYDEN RD

STE 123-515

SCOTTSDALE, AZ 85251-6632 US

CASES: AMC425238/\$34.00, AMC425239/\$34.00, AMC425240/\$34.00, AMC425241/\$34.00 LOCATABLE MINERALS / MINING CLAIMS- NEW,UNADJUD, ONE OR MORE AUTH NOS / NEW MINING CLAIM MAINT FEE \$140 CASES: AMC425238/\$140.00, AMC425239/\$140.00, AMC425240/\$140.00, AMC425241/\$140.00 LOCATABLE MINERALS / MINING CLAIMS- NEW,UNADJUD, ONE OR MORE AUTH NOS /	LINE #	QTY	DESCRIPTION	REMARKS	UNIT PRICE	TOTAL
2 4.00 NEW,UNADJUD, ONE OR MORE AUTH NOS / NEW MINING CLAIM MAINT FEE \$140 CASES: AMC425238/\$140.00, AMC425239/\$140.00, AMC425240/\$140.00, AMC425241/\$140.00 LOCATABLE MINERALS / MINING CLAIMS- NEW,UNADJUD, ONE OR MORE AUTH NOS /	1	4.00	NEW,UNADJUD, ONE OR MORE AUTH NOS / NEW MINING CLAIM LOCATION FEE \$34 CASES: AMC425238/\$34.00, AMC425239/\$34.00,		- n/a -	136.00
NEW,UNADJUD, ONE OR MORE AUTH NOS /	2	4.00	NEW,UNADJUD, ONE OR MORE AUTH NOS / NEW MINING CLAIM MAINT FEE \$140 CASES: AMC425238/\$140.00, AMC425239/\$140.00,		- n/a -	560.00
CASES: AMC425238/\$20.00, AMC425239/\$20.00, AMC425240/\$20.00, AMC425241/\$20.00	3	4.00	NEW,UNADJUD, ONE OR MORE AUTH NOS / NEW MINING CLAIM PROCESSING FEE \$20 CASES: AMC425238/\$20.00, AMC425239/\$20.00,		- n/a -	80.00

PAYMENT INFORMATION							
NOTE: It	NOTE: Items will appear on credit card statement as "Bureau of Land Mgmt CO".						
1 AMOUNT: 776.00 POSTMARKED: N/A							
	TYPE:	CREDIT CARD	RECEIVED:	10/25/2013			
	NAME:	SMITH, CARRIE 3370 N HAYDEN RD STE 123-515 SCOTTSDALE AZ 85251-6632 US					
	CARD NO:	XXXXXXXXXXXX9678	AUTH CODE:	035966			

NAME ON CARD:	CARRIE SMITH
EXPIRES:	10/2015
 SIGNATURE:	

REN	MARKS

This receipt was generated by the automated BLM Collections and Billing System and is a paper representation of a portion of the official electronic record contained therein.

NOTICE!!

These documents have been scanned!

Do not place un-scanned documents beneath this notice!

Do not remove this notice from this file!

GPO Jacket No. 560-102 Print Order 61540 Rise Business Services, LLC Job=AZ15 5/10/2019



Box Number = AZ15036



Claim Begin-End: AMC425238-AMC425241

2 Correspondence



NO DOCUMENTS FOUND

NO DOCUMENTS FOUND

NOTICE!!

These documents have been scanned!

Do not place un-scanned documents beneath this notice!

Do not remove this notice from this file!

GPO Jacket No. 560-102 Print Order 61540 Rise Business Services, LLC Job=AZ15 5/10/2019



Box Number= AZ15036



Claim Begin-End: AMC425238-AMC425241

3 Transfers



THIS QUITCLAIM DEED, Executed this

Day of

424817 425055 424885 425238

By the following party, hereinafter to as GRANTOR,

BLM DATE STAMP:

Name:

VPG, Inc. (Roderick Prat)

Whose Address is:

36610 N 355th Ave

Wickenburg, AZ 85390-2092

To second party, hereinafter referred to as GRANTEE.

Name:

VPH LLC (Todd Beal)

Whose Address is:

36610 N 355th Ave

Wickenburg, AZ 85390-2092

WITNESSETH, That the said GRANTOR, for good consideration and the sum of Ten Dollars (\$10.00), paid by the GRANTEE, the receipt whereof is hereby acknowledged, does hereby remise, release and quitclaim unto the said GRANTEE forever, all the right, title, and claim which the said GRANTOR has in and to the following described mining claim, and improvements and appurtenances thereto in the County of: Maricopa, State of: Arizona, to wit:

MINING CLAIM: AMC 424817, TM 1; Located In Section 36, Township 6N, Range 6W

NO TRANSFER FEE NECESSARY EXEMPT From ARS 11-1133 and 11-1137 by ARS 11-1134 A-6

IN WITNESS WHEREOF, The said GRANTOR has signed and sealed these presents the day and year first above written. Signed, sealed and delivered in the presence of: Name: Signature: State

Roderick Prat

ARIZONA

STATE OF **COUNTY OF**

MARICOPA VAVADAI

12/1/2016 On

before me.

Appeared

Roderick Prat

Personally known to me (or proved to me on the basis of satisfactory evidence) to be the person whose name is subscribed to me within instrument and acknowledged to me that he executed the same in his authorized capacity, and that by his signature on the instrument the person acted. executed the instrument.

WITNESS my hand and official seal.

The For

Signature of Notary

Affiant Known Produced ID ~ Type of ID CANADIAN

JEANNE F. MORRIS Notary Public - State of Arizona YAVAPAI COUNTY My Comm. Expires Oct. 2, 2018

NO. OF CLAIMS **AMOUNT**

RECEIPT NO. INIT.

** BLM-ASO**

My Commission Expires:


10/2/2018

	QI	UIT CLA	IM DEI	ED			
THIS QUITCLAIM	DEED, Executed	this	Day of	e e			
By the following part	y, hereinafter to	as GRANT(OR,	DI MEDATER OT	DA BAD		
Name: Whose Address is:	VPG, Inc. (Rod 36610 N 355th A Wickenburg, A	Ave	92	BLM DATE ST	. AIVIP:	. 2015	
To second party, here	einafter referred to	o as GRAN	TEE,			L - 333	0
Name: Whose Address is:	VPH LLC (Tod 36610 N 355th A Wickenburg, AZ	lve	92		ANDELIA		
WITNESSETH, That (\$10.00), paid by the remise, release and q which the said GRAN improvements and approvements and approvements.	GRANTEE, the uitclaim unto the NTOR has in and opurtenances there	receipt whe said GRAN to the follow eto in the Co	reof is he TEE force wing descounty of:	ereby acknowledge ever, all the right, cribed mining clai Maricopa, State	ed, does h title, and im, and of: Arizo	ereby claim na, to	wit:
MINING CLAIM: A	AMC 424818, TI	M 2; Locate	NO TI EXEN	etion 36, Townshi RANSFER FEE N MPT From ARS 1 by ARS 11-1134	NECESSA 11-1133 a	RY	•
IN WITNESS WHER and year first above v Name: Roder	written. Signed, se					the da	ay
STATE OF COUNTY OF On 12/6/20 Appeared Roder Personally known to whose name is subscisame in his authorize executed the instrument	ick Prat me (or proved to ribed to me withind d capacity, and th	n instrumen	e, ——— pasis of sa t and ack	nowledged to me	that he ex	cecute	d the

WITNESS my hand and official seal.

Signature of Notary

Affiant Known Produced ID Type of ID Companian I.D




	QUIT CEA			
THIS QUITCLAIM	DEED, Executed this	Day of		
By the following part	y, hereinafter to as GRANTO		M DATE STAM	D.
Name: Whose Address is:	VPG, Inc. (Roderick Prat) 36610 N 355 th Ave Wickenburg, AZ 85390-20		I DATE STAM	2015
To second party, here	einafter referred to as GRAN	TEE,		
Name: Whose Address is:	VPH LLC (Todd Beal) 36610 N 355 th Ave Wickenburg, AZ 85390-20	92		-7 A 9:3
(\$10.00), paid by the remise, release and q which the said GRAN	t the said GRANTOR, for go GRANTEE, the receipt whe uitclaim unto the said GRAN NTOR has in and to the follo opurtenances thereto in the C	reof is hereby TEE forever, wing described	acknowledged, do all the right, title, d mining claim, an	oes hereby and claim nd
MINING CLAIM:	AMC 424885, TM 3; Locat	ed In Section 3	36, Township 6N	, Range 6W
		EXEMPT	SFER FEE NECE From ARS 11-11 RS 11-1134 A-6	
and year first above	REOF, The said GRANTOR written. Signed, sealed and deck Prat Signature:_			sents the day
Personally known to whose name is subsc	me (or proved to me on the laribed to me within instrument capacity, and that by his signal, official seal.	ne, basis of satisfact and acknowled	edged to me that instrument the pe	he executed the
Signature of Notary			ME CHINES	T.D.

JEANNE F. MORRIS
Notary Public - State of Arizona
YAVAPAI COUNTY
My Comm. Expires Oct. 2, 2018

•	QUI	T CLAIM	DEED	
THIS QUITCLAIM	DEED, Executed th	is Da	y of	
By the following par	ty, hereinafter to as	GRANTOR,		
Name: Whose Address is:	VPG, Inc. (Roder 36610 N 355th Av Wickenburg, AZ	e	BLM DATE S	
To second party, here	einafter referred to a	as GRANTEE	' 2	2015 DEC
Name: Whose Address is:	VPH LLC (Todd 36610 N 355th Av Wickenburg, AZ	e		2-7 A 9
(\$10.00), paid by the remise, release and q which the said GRAI	GRANTEE, the requitclaim unto the sand to opurtenances thereto	ceipt whereof id GRANTEF the following in the Count	is hereby acknowled E forever, all the right described mining cly of: Maricopa , Stat	sum of Fen Dollars illged, does hereby at, title, and claim laim, and the of: Arizona, to wit:
		E	O TRANSFER FEE XEMPT From ARS 137 by ARS 11-1134	S 11-1133 and 11-
IN WITNESS WHEI and year first above when the Name: Roder	written. Signed, seal	ANTOR has sled and delive mature:	signed and sealed the red in the presence o	ese presents the day of:
Personally known to	ick Prat me (or proved to m ribed to me within i d capacity, and that	nstrument and	d acknowledged to m	ence) to be the person are that he executed the the person acted,


Affiant Known Produced ID
Type of ID CAMADIAN TO



Signature of Notary

ITNESS my hand and official seal.

	QUIT CLA	AIM DEED	
THIS QUITCLAIM	DEED, Executed this	Day of	
By the following par	ty, hereinafter to as GRANT	OR, BLM DATE ST	гамр.
Name: Whose Address is:	VPG, Inc. (Roderick Prat) 36610 N 355 th Ave Wickenburg, AZ 85390-20		73 I
To second party, here	einafter referred to as GRAN	NTEE,	
(\$10.00), paid by the	VPH LLC (Todd Beal) 36610 N 355th Ave Wickenburg, AZ 85390-20 t the said GRANTOR, for go GRANTEE, the receipt who uitclaim unto the said GRAN	ood consideration and the secret is hereby acknowledge	ed, does hereby
which the said GRAI	NTOR has in and to the follopurtenances thereto in the C	owing described mining claim	im, and
MINING CLAIM: and Section 36, Tow	AMC 424820, TM 5; Locat Inship 6N, Range 6W	ted In Section 31, Townsh	ip 6N, Range 5W
		NO TRANSFER FEE N EXEMPT From ARS 1137 by ARS 11-1134	11-1133 and 11-
and year first above v	REOF, The said GRANTOR written. Signed, sealed and dick Prat Signature:_	has signed and sealed these lelivered in the presence of:	e presents the day
Personally known to whose name is subsc	ick Prat me (or proved to me on the ribed to me within instrument d capacity, and that by his significant.	basis of satisfactory evidence and acknowledged to me ignature on the instrument to	that he executed the he person acted,
Signature of Notary		Affiant Known Type of ID CANADI	Produced ID



	QUIT	CLAIM DEI	ED		
THIS QUITCLAIM	DEED, Executed this	Day of			
By the following part	y, hereinafter to as GR	ANTOR,	BLM DATE STAN	мD.	
Name: Whose Address is:	VPG, Inc. (Roderick I 36610 N 355th Ave Wickenburg, AZ 8539	•	DUN DATE STAN		
To second party, here	inafter referred to as G]
Name: Whose Address is:	VPH LLC (Todd Beal 36610 N 355th Ave Wickenburg, AZ 8539	•			
(\$10.00), paid by the remise, release and q which the said GRAN improvements and ap	the said GRANTOR, for GRANTEE, the receip uitclaim unto the said OUTOR has in and to the purtenances thereto in AMC 424821, TM 6; I	t whereof is her FRANTEE fore following desc the County of:	reby acknowledged, ever, all the right, title cribed mining claim, Maricopa, State of:	does here e, and cla and Arizona	eby aim , to wit:
		EXEM	RANSFER FEE NEC IPT From ARS 11-1 oy ARS 11-1134 A-6	1133 and	
and year first above v	REOF, The said GRAN written. Signed, sealed a sick Prat Signature	ınd delivered ir		esents th	e day
Personally known to whose name is subscr	ick Prat me (or proved to me on ribed to me within instr d capacity, and that by	the basis of sa ument and ack	nowledged to me that	t he exec	uted the

Affiant Known Pro


Produced ID



WITNESS my hand and official seal.

Signature of Notary

	QUIT CLA	IM DEED				
THIS QUITCLAIM	DEED, Executed this	Day of				
By the following par	ty, hereinafter to as GRANT		M D ATE CT	A M/D		
Name: Whose Address is:	VPG, Inc. (Roderick Prat) 36610 N 355 th Ave Wickenburg, AZ 85390-20		M DATE STA	AMP:	2015 050	
To second party, here	einafter referred to as GRAN	TEE,		1		
Name: Whose Address is:	VPH LLC (Todd Beal) 36610 N 355 th Ave Wickenburg, AZ 85390-20	92			A 9: 29	
(\$10.00), paid by the remise, release and q which the said GRAN	t the said GRANTOR, for go GRANTEE, the receipt whe uitclaim unto the said GRAN NTOR has in and to the follo opurtenances thereto in the C	reof is hereby NTEE forever, wing described	acknowledged all the right, to I mining clain	d, does he itle, and on, and	ereby claim	
	AMC 424822, TM 7; Locat vnship6N, Range 5W	ed In Section	36, Township	6N, Ra	nge 6	W
		EXEMPT	SFER FEE NE From ARS 11 RS 11-1134 A	1-1133 a		l <i>-</i>
and year first above	REOF, The said GRANTOR written. Signed, sealed and decick Prat Signature:_	has signed and elivered in the fatther	d sealed these presence of:	presents	the d	ay
Personally known to whose name is subsc	rick Prat me (or proved to me on the laribed to me within instrument and capacity, and that by his sident.	pasis of satisfact at and acknowled gnature on the Affiant	edged to me tl	hat he ex e person Produc	ecute acted	d the
(SEAL)						



		· · - · · · · · · · · · · · · · · ·		_	•			
THIS QUITCLAIM	DEED, Executed	this D	Day of					
By the following part	y, hereinafter to	as GRANTOR	•	DINGDAG		ÆD.		
•				BLM DAT	E STAN	AP:		
Name:	VPG, Inc. (Rod	lerick Prat)		• •			~	
Whose Address is:	36610 N 355th A	Ave				7.7	2815	
	Wickenburg, A					171	<u></u>	37
	· · · · · · · · · · · · · · · · · · ·	22 000 000 200 2				-	030	17.
To second party, here	einafter referred t	to as GRANTE	EE,			×. A		
			•				\supset	
Name:	VPH LLC (Too	ld Beal)				Ţ -1		· . ;
Whose Address is:	36610 N 355th A	Ave		•			ٺ ن	
	Wickenburg, A						29	
	Wickenburg, 11	2 03370-2072						
WITNESSETH, That (\$10.00), paid by the remise, release and q which the said GRAN improvements and approvements and approvements.	GRANTEE, the uitclaim unto the NTOR has in and	receipt whered said GRANTI to the following	of is here EE forev ng descr	eby acknow ver, all the r ribed minin	vledged, right, title g claim,	does he, and and	ereby claim	/ 1
MINING CLAIM: A Township 6N, Rang		M 8; Located	In Sect	ion 36, Sec	tion 26 a	and S	ection	ı 35,
			NO TD	ANSFER F	EE NEC	TECC A	DV	
				PT From A			ina 1.	L-
	•		1137 by	y ARS 11-1	.134 A-6			
IN WITNESS WHEI and year first above ventures. Roder	written. Signed, s					esents	the d	lay
STATE OF	ARIZONA	•						
		YAVARAI						
COUNTY OF	MARICOPA	•		•				
On 1216/2016		before me,		•				
Appeared Roder	ick Prat —						•	
Personally known to		me on the bas	is of sat	isfactory ev	vidence)	to be t	he ne	rson
whose name is subsc								
same in his authorize								
		nat by his sign	ature on	ine msuun	ient me l	Derson	acie	1,
executed the instrum						,		
WITNESS my hand								1.4
from From	<u> </u>	·	Affiant_	Knov		Produ)~
Signature of Notary			Type of	ID CAM	MAICH	工	17	
-1			- 4		· · · · · ·			_
(SEAL)	E MORRIS							

JEANNE F. MORRIS
Notary Public - State of Arizona
YAVAPAI COUNTY
My Comm. Expires Oct. 2, 2018

•	,	ZOII CEAI		•		
THIS QUITCLAIM	DEED, Execute	ed this	Day of			
By the following par	ty, hereinafter t	o as GRANTO				
			BI	LM DATE ST	ΓAMP:	
Name:	VPG, Inc. (Re	oderick Prat)	• .			
Whose Address is:	36610 N 355 ^t	^h Ave			7	2.3
	Wickenburg,	AZ 85390-209	2		2015 (ik S
To second party, her	einafter referred	l to as GRANT	EE,			[::] (::1
					* 1	
Name:	VPH LLC (Te	odd Beal)				ः ी
Whose Address is:	36610 N 355 ^t	h Ave			; i	r :)
	Wickenburg,	AZ 85390-209	2		\$ 2 \$	74 65
remise, release and of which the said GRA improvements and a MINING CLAIM: 6N, Range 6W	NTOR has in ar ppurtenances th	nd to the follow ereto in the Co	ing describe unty of: Ma	ed mining clair ricopa, State	im, and of: Arizon	a, to wit
			EXEMPT	ISFER FEE N From ARS RS 11-1134	11-1133 an	
IN WITNESS WHE	REOF The said	I GD ANTOD L	ng gianad ar	nd gooled thee	a mmagamta ti	ha dari
and year first above						ne day
Personally known to	rick Prat — me (or proved	before me	sis of satisfa	actory evidend	ce) to be the	e person
whose name is subsc same in his authorized	ed capacity, and	that by his sign	and acknown	ricagea to me e instrument t	that he execute the person a	cuted the
executed the instrum			•		-	•
WITNESS my hand	and official seal	l .	•	•		
tuniFr		>	Affiant	Known	Produce	d ID∼
Signature of Notary	•		Type of ID	 ,-		2

S O	JEANNE F. MORRIS Notary Public - State of Arizona YAVAPAI COUNTY My Comm. Expires Oct. 2, 2018
-----	--

THIS QUITCLAIM DEED, Executed this

Day of

By the following party, hereinafter to as GRANTOR,

BLM DATE STAMP:

Name:

VPG, Inc. (Roderick Prat)

Whose Address is:

36610 N 355th Ave

Wickenburg, AZ 85390-2092

To second party, hereinafter referred to as GRANTEE,

Name:

VPH LLC (Todd Beal)

Whose Address is:

36610 N 355th Ave

Wickenburg, AZ 85390-2092

WITNESSETH, That the said GRANTOR, for good consideration and the sum of Ten Dollars (\$10.00), paid by the GRANTEE, the receipt whereof is hereby acknowledged, does hereby remise, release and quitclaim unto the said GRANTEE forever, all the right, title, and claim which the said GRANTOR has in and to the following described mining claim, and improvements and appurtenances thereto in the County of: **Maricopa**, State of: **Arizona**, to wit:

MINING CLAIM: AMC 424825, TM 10; Located In Section 25 and Section 36, Township 6N, Range 6W

NO TRANSFER FEE NECESSARY **EXEMPT From ARS 11-1133 and 11-1137 by ARS 11-1134 A-6**

IN WITNESS WHEREOF, The said GRANTOR has signed and sealed these presents the day and year first above written. Signed, sealed and delivered in the presence of:

Name:

Roderick Prat

Signature:

STATE OF

ARIZONA

VAVROAL

COUNTY OF On 12/6/2016 MARICOPA

before me,

Appeared

Roderick Prat

Personally known to me (or proved to me on the basis of satisfactory evidence) to be the person whose name is subscribed to me within instrument and acknowledged to me that he executed the same in his authorized capacity, and that by his signature on the instrument the person acted, executed the instrument.

WITNESS my hand and official seal.

Jane FMON


Affiant Known Produced ID

Type of ID ANIANIAN TO

Signature of Notary

JEANNE F. MÖRRIS
Notary Public - State of Arizona
YAVAPAI COUNTY
My Comm. Expires Oct. 2, 2018

	Q	UIT CLAIM	DEED		
THIS QUITCLAIM	DEED, Executed	l this Da	ay of		
By the following par	ty, hereinafter to	as GRANTOR,		LM DATE S	STAMP.
Name: Whose Address is:	VPG, Inc. (Roo 36610 N 355 th Wickenburg, A	Ave	D)	LWI DATE	2615
To second party, here	einafter referred	to as GRANTE	Ε,		DEC - 7
Name: Whose Address is: WITNESSETH, Tha (\$10.00), paid by the remise, release and q which the said GRAI improvements and ap	GRANTEE, the uitclaim unto the NTOR has in and	Ave Z 85390-2092 TOR, for good or receipt whereoses said GRANTE	f is hereb E forever g describ	y acknowled; all the right ed mining c	sum of Ten Dollars lged, does hereby at, title, and claim
MINING CLAIM:	AMC 424826, T	M 11; Located	In Section	on 36, Town	aship 6N, Range 6W
]	EXEMP		NECESSARY S 11-1133 and 11- 4 A-6
IN WITNESS WHEN and year first above when Name: Roder	written. Signed, s	GRANTOR has ealed and delive Signature:	signed a ered in th	nd sealed the	ese presents the day of:
STATE OF COUNTY OF On 12/6/2016	ARIZONA MARICOPA	Janesai			



	,					
THIS QUITCLAIM I	DEED, Executed t	his I	Day of			
By the following part	y, hereinafter to a	s GRANTOI	•			
Name: Whose Address is:	VPG, Inc. (Rode 36610 N 355th A Wickenburg, AZ	ve		M DATE STA	2015	
To second party, here	inafter referred to	as GRANTI	EE,	·	HE BECT	[] []
Name: Whose Address is: WITNESSETH, That (\$10.00), paid by the	VPH LLC (Todd 36610 N 355th A Wickenburg, AZ the said GRANTO GRANTEE, the re	ve 85390-2092 OR, for good	l considerati	on and the sur	n of Ten Do	ollars
remise, release and que which the said GRAN improvements and ap	uitclaim unto the s ITOR has in and to	aid GRANT o the followi	EE forever, ng describe	all the right, ti d mining clain	tle, and clain, and	m
MINING CLAIM: A	MC 424955, TM	l 12; Locate	d In Section	ı 36, Townshi	p 6N, Rang	ge 6W
			EXEMPT	SFER FEE NE From ARS 11 RS 11-1134 A	l-1133 and	
IN WITNESS WHER and year first above w Name: Roderi	ritten. Signed, sea	RANTOR hat led and delignature:	vered in the	d sealed these presence of:	presents the	day
STATE OF COUNTY OF On 12/1/20/1 Appeared Roderi Personally known to a whose name is subscr same in his authorized	ck Prat — me (or proved to n ibed to me within	before me, ne on the bas instrument a	nd acknowl	edged to me th	nat he execu	ted th
WITNESS my hand a Signature of Notary	nt. nd official seal.		Affiant	Known	Produced 1	
(SEAL)			-750 01 110	<u> </u>		


JEANNE F. MORRIS
Notary Public - State of Arizona
YAMAPAI COUNTY
My Comm. Expires Oct. 2, 2018

	QUII OLII					
THIS QUITCLAIM	DEED, Executed this	Day of				
By the following part	ty, hereinafter to as GRANTO	•		1 A 3 ATD.		
Name: Whose Address is:	VPG, Inc. (Roderick Prat) 36610 N 355 th Ave Wickenburg, AZ 85390-20		M DATE ST	7 <u>1</u> 1	2015 [
To second party, here	einafter referred to as GRAN	ГЕЕ,			DEC - 7	(
Name: Whose Address is:	VPH LLC (Todd Beal) 36610 N 355 th Ave Wickenburg, AZ 85390-20	92		EMIX ADECIA	7 A 9: 29	
(\$10.00), paid by the remise, release and q which the said GRAN	t the said GRANTOR, for go GRANTEE, the receipt when uitclaim unto the said GRAN NTOR has in and to the follow opurtenances thereto in the Co	reof is hereby TEE forever, wing describe	acknowledge all the right, d mining clai	ed, does he title, and c m, and	Dollar ereby claim	rs
MINING CLAIM: A 6N, Range 6W	AMC 424956, TM 13; Loca	ted In Section	n 25 and Sec	tion 36, T	ownsh	ıip
		EXEMPT	SFER FEE N From ARS 1 RS 11-1134 A	1-1133 aı		
and year first above v	REOF, The said GRANTOR overitten. Signed, sealed and desick Prat Signature:	has signed and livered in the	d sealed these, presence of:	presents	the day	y
Personally known to whose name is subscr	ARIZONA MARICOPA before m ick Prat me (or proved to me on the b ribed to me within instrument d capacity, and that by his signent.	asis of satisfa and acknowl	ledged to me	that he exe	ecuted	on th
WITNESS my hand a	and official seal.	Affiant_ Type of ID	Known CAMADI	Produce		_


EAL	JEANNE F. MORRIS Notary Public - State of Arizona YAMAPAI COUNTY My Comm. Expires Oct. 2, 2018

My Commission Expires: 101212018

THIS QUITCLAIM	DEED, Executed	this Da	y of				
By the following part	ty, hereinafter to a	s GRANTOR,			· ·		
Name: Whose Address is:	VPG, Inc. (Rode 36610 N 355th A Wickenburg, AZ	ve	BLM I	DATE STAM	7V. 774 (1)	· 2016 DEC	ELM AZ
To second party, here	einafter referred to	as GRANTEI	Ε,			L - 330	2) 1)
Name: Whose Address is:	VPH LLC (Todo 36610 N 355th A Wickenburg, AZ	ve	•		N. AMECHA	A 9: 29	
WITNESSETH, That (\$10.00), paid by the remise, release and q which the said GRAN improvements and approvements and approvements.	GRANTEE, the ruitclaim unto the s NTOR has in and the	eceipt whereof said GRANTE to the followin	is hereby ack E forever, all g described m	mowledged, on the right, title ining claim, a	does he e, and c and	reby laim	
MINING CLAIM: A 36, Township 6N, R		I 14 as Ameno	led; Located	In Section 2	5 and S	Sectio	n
		F	O TRANSFE EXEMPT Fro 137 by ARS	m ARS 11-1			
IN WITNESS WHER and year first above v Name: Roder	written. Signed, se				esents t	he day	У
STATE OF	ARIZONA	,					
COUNTY OF On 1216/2016	MARICOPA ick Prat me (or proved to ribed to me within d capacity, and the	instrument an	d acknowledg	ed to me that	he exe	cuted	on the



	QU.	II CLAIM DI		
THIS QUITCLAIM	DEED, Executed the	nis Day o	f	
By the following par	ty, hereinafter to as	GRANTOR,		
	,	•	BLM DATE S'	ГАМР:
Name:	VPG, Inc. (Roder	rick Prat)	•	
Whose Address is:	36610 N 355th Av	<i>r</i> e		7. 23
	Wickenburg, AZ	85390-2092		ZOUB DEI PROED
To second party, her	einafter referred to	as GRANTEE,		AZ CZZIE CEFIC DEC - T. A 9: 2 EMX, AMEJNA
Name:	VDUIIC (Todd	Dool)		
Whose Address is:	VPH LLC (Todd	•		
whose Address is:	36610 N 355th Av			:: - : -:-
	Wickenburg, AZ	85390-2092		A 9: 29
which the said GRA improvements and a MINING CLAIM: 25, Township 6N, F	ppurtenances theret AMC 424958, TM	o in the County o	f: Maricopa, State	of: Arizona , to with
		EXE	TRANSFER FEE I CMPT From ARS by ARS 11-1134	11-1133 and 11-
IN WITNESS WHE	REOF, The said GF	RANTOR has sign	ned and sealed thes	e presents the day
and year first above	written. Signed, sea	led and delivered	in the presence of	;
		gnature: Otto	trati	
				
STATE OF COUNTY OF	ARIZONA MARICOP A	avacai	,	
On 12/1/2016	MARICOFA	hafara ma		
	rick Prat —	before me,	•	
* *				N 1 11
Personally known to	ine (or proved to in		satisfactory eviden	ce) to be the person
whose name is subsc	od conscient and the	instrument and ac	knowledged to me	that he executed the
same in his authorize		t by his signature	on the instrument	me person acted,
executed the instrum				
WITNESS my hand	and official seal.	A CC	, TF	D 1
		Affia		Produced ID
Signature of Notary		Type	of ID CAHAI	21 UX IN



My Commission Expires: 101212018

	Q	UIT CLA	IM DEE	D -		
THIS QUITCLAIM	DEED, Executed	l this	Day of			
By the following par	ty, hereinafter to	as GRANT	*	BLM DATE	STAMP.	
Name: Whose Address is:	VPG, Inc. (Roc 36610 N 355th Wickenburg, A	Ave		BLAT DATE	<u></u> 	201b
To second party, here	einafter referred	to as GRAN	TEE,			DEC - T
Name: Whose Address is:	VPH LLC (Too 36610 N 355 th Wickenburg, A	Ave	92			7 A 9 20
WITNESSETH, That (\$10.00), paid by the remise, release and qubich the said GRAI improvements and approvements and approvements and approvements.	GRANTEE, the uitclaim unto the NTOR has in and opurtenances the	receipt whe e said GRAN I to the follo reto in the C	reof is here ITEE forev wing descr ounty of: N	eby acknowled er, all the right ibed mining caricopa, Sta	dged, does heart, title, and claim, and te of: Arizo	ereby claim na, to wit
6N, Range 6W			EXEM	ANSFER FEE PT From AR ARS 11-113	S 11-1133 a	
IN WITNESS WHEN and year first above when Name: Roder	written. Signed, s	GRANTOR sealed and de Signature:	has signed elivered in Attalia	and sealed the the presence of	ese presents of:	the day
STATE OF COUNTY OF On 12 12 2 1 Appeared Roder Personally known to whose name is subsc same in his authorize	ick Prat me (or proved to ribed to me with d capacity, and t	in instrumen	ne, pasis of sati t and ackno	owledged to n	ne that he ex	ecuted th

Affiant Known Prod Type of ID CANDIAN


Produced ID

JEANNE F. MORRIS
Notary Public - State of Arizona
YAWAPAI COUNTY
My Comm. Expires Oct. 2, 2018

WITNESS my hand and official seal.


Signature of Notary

	QU	JIT CLAIM	DEED				
THIS QUITCLAIM	DEED, Executed	this Day	y of				
By the following par	ty, hereinafter to a	as GRANTOR,	DI I	M DATE STA	MD.		
Name: Whose Address is:	VPG, Inc. (Rodo 36610 N 355 th A Wickenburg, AZ	ve	BL	M DATE STA		2016	173
To second party, here	einafter referred to	as GRANTEE	,		SIIX, AEIZ	DEC - 7	
Name: Whose Address is:	VPH LLC (Toda 36610 N 355 th A Wickenburg, AZ	ve			VIII IN	1 A 9: 28	
WITNESSETH, That (\$10.00), paid by the remise, release and qubich the said GRAD improvements and approvements and approvements and approvements.	GRANTEE, the uitclaim unto the NTOR has in and	receipt whereof said GRANTER to the following	is hereby and the forever, and described	acknowledged all the right, ti I mining claim	l, does l tle, and i, and	nereby claim	1
MINING CLAIM: 6N, Range 6W	AMC 424960, TN	A 17 as Amend	ed; Locat	ed In Section	25, To	wnshi	ip
		\mathbf{E}	XEMPT 1	SFER FEE NE From ARS 11 RS 11-1134 A-	-1133 a		l-
IN WITNESS WHE and year first above Name: Roder	written. Signed, se		red in the		presents —	s the d	ay
STATE OF COUNTY OF On 12 16 12 016 Appeared Roder Personally known to whose name is subsessame in his authorize executed the instrum WITNESS my hand	me (or proved to ribed to me within ed capacity, and the ent.	n instrument and at by his signat	d acknowle ure on the	edged to me the	at he expersor	xecute acted	ed the
Signature of Notary			ffiant_ ype of ID	Known LANAN	AW	tea IL	, _



10/2/2015 My Commission Expires: _

•	QUII CLA	MIMI DEE	U
THIS QUITCLAIM	DEED, Executed this	Day of	
By the following par	ty, hereinafter to as GRANT	•	BLM DATE STAMP:
Name: Whose Address is:	VPG, Inc. (Roderick Prat) 36610 N 355th Ave Wickenburg, AZ 85390-20	,	DEM DATE STAMT:
To second party, here	einafter referred to as GRAN	NTEE,	
Name: Whose Address is:	VPH LLC (Todd Beal) 36610 N 355th Ave Wickenburg, AZ 85390-20	092	
(\$10.00), paid by the remise, release and q which the said GRA?	GRANTEE, the receipt who uitclaim unto the said GRAN NTOR has in and to the follo	ereof is here NTEE forev owing descri	eration and the sum of Ten Dollars by acknowledged, does hereby er, all the right, title, and claim ibed mining claim, and faricopa, State of: Arizona, to with
MINING CLAIM:	AMC 425055, TM 18; Loc	ated In Sec	tion 26, Township 6N, Range 6W
		EXEM	ANSFER FEE NECESSARY PT From ARS 11-1133 and 11- ARS 11-1134 A-6
and year first above v	REOF, The said GRANTOR written. Signed, sealed and coick Prat Signature:	Chas signed delivered in	and sealed these presents the day the presence of:
Personally known to whose name is subscisame in his authorize executed the instrume WITNESS my hand	ribed to me within instrumed capacity, and that by his sent. and official seal.	me, basis of sati nt and acknot ignature on Affiant_	sfactory evidence) to be the person owledged to me that he executed the the instrument the person acted,
Signature of Notary		Type of	ID COMPONDION 1D




My Commission Expires:

THIS QUITCLAIM	DEED, Executed this	Day of	
By the following par	ty, hereinafter to as GRA		
Name: Whose Address is:	VPG, Inc. (Roderick Pr 36610 N 355th Ave Wickenburg, AZ 85390	at)	TE STAMP:
To second party, her	einafter referred to as GR	ANTEE,	DEC -1 DEC -1
Name: Whose Address is:	VPH LLC (Todd Beal) 36610 N 355 th Ave Wickenburg, AZ 85390	-2092	N EE -7 A \$ 28 Noenia, anizsia
(\$10.00), paid by the remise, release and of which the said GRA	t the said GRANTOR, for GRANTEE, the receipt valuitclaim unto the said GR NTOR has in and to the for ppurtenances thereto in the	whereof is hereby acknow ANTEE forever, all the ollowing described mini-	wledged, does hereby right, title, and claim
MINING CLAIM: 6N, Range 6W	AMC 425056, TM 19; L	ocated In Section 35 ar	nd Section 26, Township
		NO TO ANGEED	FEE NECESSARY
			ARS 11-1133 and 11-
and year first above	REOF, The said GRANTO written. Signed, sealed and rick Prat Signature	EXEMPT From 1137 by ARS 11- OR has signed and sealed delivered in the presen	ARS 11-1133 and 11- 1134 A-6 d these presents the day

JEANNE F. MORRIS
Notary Public - State of Arizona
YAVAPAI COUNTY
My Comm. Expires Oct. 2, 2018

THIS QUITCLAIM I	DEED, Executed this	Day of			
By the following part	y, hereinafter to as GRANT	-	,		
Name: Whose Address is:	VPG, Inc. (Roderick Prat) 36610 N 355th Ave Wickenburg, AZ 85390-20		M DATE STA	MP:	2016 2016
To second party, here	inafter referred to as GRAN	TEE,		in Si	AZ :
Name: Whose Address is:	VPH LLC (Todd Beal) 36610 N 355th Ave Wickenburg, AZ 85390-20 the said GRANTOR, for go		ion and the au	X ANZUNA	-7 A 9 28 28 28 28 28 28 28 28 28 28 28 28 28
(\$10.00), paid by the remise, release and que which the said GRAN	GRANTEE, the receipt whe uitclaim unto the said GRANTOR has in and to the follow purtenances thereto in the C	reof is hereby ITEE forever, wing describe	acknowledged all the right, ti d mining clain	d, does he itle, and cl n, and	reby laim
MINING CLAIM: A	AMC 425057, TM 20; Loca	ted In Section	n 35, Townshi	ip 6N, Ra	nge 6W
		EXEMPT	ISFER FEE NE From ARS 11 RS 11-1134 A	1-1133 an	
and year first above v	REOF, The said GRANTOR written. Signed, sealed and decick Prat Signature:			presents t	he day
STATE OF COUNTY OF On 12 (6/2016 Appeared Roder	ARIZONA MARICOPA before mick Prat				· .
Personally known to whose name is subscr	me (or proved to me on the bribed to me within instrument d capacity, and that by his signt.	t and acknow	ledged to me tl	hat he exe	cuted the
Signature of Notary		Affiant Type of ID	Known Known	Produce	



Day of

THIS QUITCLAIM DEED, Executed this	Da
By the following party, hereinafter to as GR	ANTOR,

Name:

VPG. Inc. (Roderick Prat)

Whose Address is:

36610 N 355th Ave

Wickenburg, AZ 85390-2092

To second party, hereinafter referred to as GRANTEE,

Name:

VPH LLC (Todd Beal)

Whose Address is:

36610 N 355th Ave

Wickenburg, AZ 85390-2092

WITNESSETH, That the said GRANTOR, for good consideration and the sum of Ten Dollars (\$10.00), paid by the GRANTEE, the receipt whereof is hereby acknowledged, does hereby remise, release and quitclaim unto the said GRANTEE forever, all the right, title, and claim which the said GRANTOR has in and to the following described mining claim, and improvements and appurtenances thereto in the County of: Maricopa, State of: Arizona, to wit:

MINING CLAIM: AMC 425058, TM 21; Located In Section 35, Township 6N, Range 6W

NO TRANSFER FEE NECESSARY EXEMPT From ARS 11-1133 and 11-1137 by ARS 11-1134 A-6

BLM DATE STAMP:

IN WITNESS WHEREOF, The said GRANTOR has signed and sealed these presents the day and year first above written. Signed, sealed and delivered in the presence of: Name: Signature:

Roderick Prat

STATE OF **COUNTY OF** ARIZONA **MARICOPA** 14021A

12/1/2016 On

before me,

Appeared

Roderick Prat

Personally known to me (or proved to me on the basis of satisfactory evidence) to be the person whose name is subscribed to me within instrument and acknowledged to me that he executed the same in his authorized capacity, and that by his signature on the instrument the person acted. executed the instrument.

WITNESS my hand and official seal.


war France

Affiant

Produced ID

Signature of Notary

Known Type of ID CAMADIAN



·	Q	UIT CLA	IM DEE	D			
THIS QUITCLAIM	DEED, Executed	l this	Day of				
By the following part	y, hereinafter to	as GRANT		BLM DATE	STAMP:		
Name: Whose Address is:	VPG, Inc. (Roc 36610 N 355 th Wickenburg, A	Ave			~c;	2016	
To second party, here	einafter referred	to as GRAN	TEE,			030	>/\ (\sigma)
Name: Whose Address is:	VPH LLC (To 36610 N 355 th Wickenburg, A	Ave	92		ARIECK	-7 A ¢2	
WITNESSETH, That (\$10.00), paid by the remise, release and q which the said GRAN improvements and approvements are approvements.	GRANTEE, the uitclaim unto the NTOR has in and opurtenances the	e receipt whe e said GRAN I to the follo reto in the C	ereof is here NTEE forev wing description ounty of: I	eby acknowle ver, all the rig ibed mining of Maricopa, Sta	edged, does heht, title, and claim, and ate of: Arizo	n Dolla nereby claim na, to	wit:
			EXEM	ANSFER FEI PT From AR 7 ARS 11-11 3	RS 11-1133 a		-
IN WITNESS WHEI and year first above when the same in						the da	ıy
STATE OF COUNTY OF On 12 11 2016	ARIZONA MARICOPA	VAVAQ6 before n				`	
Appeared Roder Personally known to whose name is subsc same in his authorize executed the instrume WITNESS my hand	ribed to me with d capacity, and rent.	in instrumen that by his si	nt and ackn	owledged to i	me that he ex	recuted	d the

Affiant Known Pro


Produced ID ー

JEANNE F. MORRIS
Notary Public - State of Arizona
YAMAPAI COUNTY
My Comm. Expires Oct. 2, 2018

and F man

Signature of Notary

	QUII CEA			•
THIS QUITCLAIM	DEED, Executed this	Day of		
By the following par	ty, hereinafter to as GRANTO	-	M DATE STA	AMD.
Name: Whose Address is:	VPG, Inc. (Roderick Prat) 36610 N 355 th Ave Wickenburg, AZ 85390-209		VI DATE STA	AMP:
To second party, here	einafter referred to as GRAN	ГЕЕ,		
Name: Whose Address is: WITNESSETH, Tha	VPH LLC (Todd Beal) 36610 N 355 th Ave Wickenburg, AZ 85390-209 t the said GRANTOR, for go		on and the sur	STATE STICE - 7 A 9 2 Collars n of Ten Dollars
(\$10.00), paid by the remise, release and q which the said GRAI	GRANTEE, the receipt when uitclaim unto the said GRAN NTOR has in and to the follow opurtenances thereto in the Co	reof is hereby TEE forever, wing described	acknowledged all the right, ti d mining clain	d, does hereby itle, and claim n, and
MINING CLAIM: 6N, Range 6W	AMC 425239, TM 23 as Am	ended; Loca	ted In Section	25, Township
		EXEMPT	SFER FEE NE From ARS 1 1 RS 11-1134 A	l-1133 and 11-
and year first above	REOF, The said GRANTOR written. Signed, sealed and derick Prat Signature:			presents the day
Personally known to whose name is subsc same in his authorize executed the instrum WITNESS my hand	rick Prat — me (or proved to me on the baribed to me within instrumented capacity, and that by his signent. and official seal.	e, asis of satisfa t and acknowl	edged to me the instrument the Known	hat he executed the person acted, Produced ID
Signature of Notary		Type of ID	CAHAD	14H TO



	2022 022		
THIS QUITCLAIM	DEED, Executed this	Day of	
By the following par	ty, hereinafter to as GRAN	•	THE CUT ARAD.
Name: Whose Address is:	VPG, Inc. (Roderick Prat 36610 N 355th Ave Wickenburg, AZ 85390-2)	TE STAMP:
To second party, here	einafter referred to as GRA	NTEE,	7. XIN3
Name: Whose Address is:	VPH LLC (Todd Beal) 36610 N 355th Ave Wickenburg, AZ 85390-2	2092	A 9 28 ARIZCAA
(\$10.00), paid by the remise, release and q which the said GRAI	t the said GRANTOR, for a GRANTEE, the receipt whe uitclaim unto the said GRANTOR has in and to the follopurtenances thereto in the	nereof is hereby acknown and it has a horizontal the lowing described mini	owledged, does hereby e right, title, and claim ing claim, and
MINING CLAIM: 6N, Range 6W	AMC 425240, TM 24 as A	amended; Located In	Section 25, Township
		A Committee of the Comm	FEE NECESSARY ARS 11-1133 and 11- -1134 A-6
and year first above	REOF, The said GRANTO written. Signed, sealed and ick Prat Signature:	delivered in the presen	ed these presents the day nce of:
Personally known to whose name is subscisame in his authorize executed the instrum WITNESS my hand	rick Prat — me (or proved to me on the ribed to me within instrumed capacity, and that by his ent. and official seal.	me, basis of satisfactory of the structure on the instructure of the	to me that he executed the ament the person acted, Dwn Produced ID
Signature of Notary	•	Type of ID 26	1.7 Haldane



		QUI	IT CLAIM DE	EED		
THIS QU	ITCLAIM	DEED, Executed th	nis Day of	f		
By the fo	llowing par	ty, hereinafter to as	GRANTOR,	DIMBAT	PE CTAMB.	
Name: Whose A	ddress is:	VPG, Inc. (Roder 36610 N 355 th Av Wickenburg, AZ	e	BLW DAT	re stamp:	20 7
To second	d party, her	einafter referred to	as GRANTEE,			DEC
Name: Whose A		VPH LLC (Todd 36610 N 355 th Av Wickenburg, AZ t the said GRANTO	re 85390-2092	ideration and	the sum of Te	n Dollars
(\$10.00), remise, rewhich the	paid by the clease and q said GRA	GRANTEE, the re- uitclaim unto the sa NTOR has in and to opurtenances thereto	ceipt whereof is haid GRANTEE for the following de	nereby acknow rever, all the rescribed minin	wledged, does l right, title, and ag claim, and	hereby l claim
MINING 6N, Rang		AMC 425241, TM	25 as Amended;	Located In S	Section 25, To	wnship
			EXE		FEE NECESSA ARS 11-1133 : 1134 A-6	
IN WITN and year to Name:	first above	REOF, The said GR written. Signed, sea rick Prat Sig	ANTOR has signaled and delivered gnature:	in the present	l these presents ce of:	s the day
Appeared Personally	OF 1612016 Roder y known to	ick Prat —— me (or proved to m	before me,	satisfactory ev	vidence) to be	the person
same in h	is authorize the instrum		instrument and act by his signature	knowledged to on the instrum	o me that he ex nent the persor	xecuted the acted,
	S my hand	and official seal.	Affia	nt Knov	vn Produ	ced ID

Affiant Known Produced ID

Type of ID CANADIAH TI

(SEA JEANNE F. MORRIS Notary Public - State of Arizona YAVAPAI COUNTY My Comm. Expires Oct. 2, 2018

Signature of Notary

THIS QUITCLAIM I	DEED, Executed this	Day of		
By the following part	y, hereinafter to as GRAN	•		
Name: Whose Address is:	VPG, Inc. (Roderick Prat 36610 N 355th Ave Wickenburg, AZ 85390-2)	M DATE STA	MP: 2016 FH
To second party, here	inafter referred to as GRA	NTEE,		A AZ SIX.
(\$10.00), paid by the remise, release and que which the said GRAN	VPH LLC (Todd Beal) 36610 N 355th Ave Wickenburg, AZ 85390-2 the said GRANTOR, for g GRANTEE, the receipt what the said GRANTOR has in and to the following the said of the said of the following the said of	good consideratinereof is hereby NTEE forever, lowing described	acknowledged all the right, ti d mining claim	n of Ten Pollars' I, does hereby tle, and claim n, and
MINING CLAIM: A	purtenances thereto in the AMC 428309, TM 26; Loonship 6N, Range 6W		_	
and year first above v	EOF, The said GRANTOI vritten. Signed, sealed and ck Prat Signature:	EXEMPT 1137 by Al R has signed and delivered in the	RS 11-1134 A- d sealed these j	-1133 and 11- -6
STATE OF COUNTY OF On 12 6 2016 Appeared Roderi Personally known to a whose name is subscr same in his authorized executed the instrume WITNESS my hand a Signature of Notary (SEAL) JEANNE	ARIZONA before ck Prat me (or proved to me on the libed to me within instrumed capacity, and that by his sent. nd official seal.	me, basis of satisfaent and acknowlesignature on the	edged to me th	e person acted, Produced ID
YAVAP	- State of Arizona AI COUNTY spires Oct. 2, 2018	,		

OUIT CLAIM DEED THIS QUITCLAIM DEED, Executed this Day of By the following party, hereinafter to as GRANTOR, **BLM DATE STAMP:** Name: VPG, Inc. (Roderick Prat) Whose Address is: 36610 N 355th Ave Wickenburg, AZ 85390-2092 To second party, hereinafter referred to as GRANTEE, Name: VPH LLC (Todd Beal) Whose Address is: 36610 N 355th Ave Wickenburg, AZ 85390-2092 WITNESSETH, That the said GRANTOR, for good consideration and the sum of Ten Dollars (\$10.00), paid by the GRANTEE, the receipt whereof is hereby acknowledged, does hereby remise, release and quitclaim unto the said GRANTEE forever, all the right, title, and claim which the said GRANTOR has in and to the following described mining claim, and improvements and appurtenances thereto in the County of: Maricopa, State of: Arizona, to wit: MINING CLAIM: AMC 428310, TM 27; Located In Section 31, Township 6N, Range 5W and Section 36, Township 6N, Range 6W NO TRANSFER FEE NECESSARY EXEMPT From ARS 11-1133 and 11-1137 by ARS 11-1134 A-6 IN WITNESS WHEREOF, The said GRANTOR has signed and sealed these presents the day and year first above written. Signed, sealed and delivered in the presence of:

Name:	Roderick Prat	Signature: 71
STATE OF COUNTY OF On \	ARIZONA MARICOPA Roderick Prat	before me,
Appeared	Nouclick I lat	

Personally known to me (or proved to me on the basis of satisfactory evidence) to be the person whose name is subscribed to me within instrument and acknowledged to me that he executed the same in his authorized capacity, and that by his signature on the instrument the person acted, executed the instrument.

WITNESS my hand and official seal. and From Known Produced ID Type of ID CAMADIAM FD Signature of Notary



10/2/2018 My Commission Expires:

THIS QUITCLAIM DEED, Executed this

Day of

By the following party, hereinafter to as GRANTOR,

BLM DATE STAMP:

Name:

VPG, Inc. (Roderick Prat)

Whose Address is:

36610 N 355th Ave

Wickenburg, AZ 85390-2092

To second party, hereinafter referred to as GRANTEE,

Name:

VPH LLC (Todd Beal)

Whose Address is:

36610 N 355th Ave

Wickenburg, AZ 85390-2092

SLM AZ STATE CTFICE

2016 DEC - T A 9: 28

WITNESSETH, That the said GRANTOR, for good consideration and the sum of Ten Dollars (\$10.00), paid by the GRANTEE, the receipt whereof is hereby acknowledged, does hereby remise, release and quitclaim unto the said GRANTEE forever, all the right, title, and claim which the said GRANTOR has in and to the following described mining claim, and improvements and appurtenances thereto in the County of: Maricopa, State of: Arizona, to wit:

MINING CLAIM: AMC 428311, TM 28; Located In Section 31, Township 6N, Range 5W

NO TRANSFER FEE NECESSARY EXEMPT From ARS 11-1133 and 11-1137 by ARS 11-1134 A-6

IN WITNESS WHEREOF, The said GRANTOR has signed and sealed these presents the day and year first above written. Signed, sealed and delivered in the presence of:

Name:

Roderick Prat

Signature:

STATE OF

ARIZONA

i aga ua l

COUNTY OF MARICOPA
On 12/6/2016

before me,

Appeared

Roderick Prat

Personally known to me (or proved to me on the basis of satisfactory evidence) to be the person whose name is subscribed to me within instrument and acknowledged to me that he executed the same in his authorized capacity, and that by his signature on the instrument the person acted, executed the instrument.

WITNESS my hand and official seal.

Jane France

Affiant Known


Produced ID "

Signature of Notary

Type of ID

CA VAIGANAS


(SEAL)



My Commission Expires:

10/2/2018


	QU	IT CLAIM D	EED	
THIS QUITCLAIM	DEED, Executed	his Day	of	
By the following part	ty, hereinafter to a	s GRANTOR,		
Name: Whose Address is:	VPG, Inc. (Rode 36610 N 355th A Wickenburg, AZ	ve	BLM DATI	
To second party, here	einafter referred to	as GRANTEE,		LM AZ S PROENI
(\$10.00), paid by the remise, release and q which the said GRAN	GRANTEE, the ruitclaim unto the s	ve 85390-2092 OR, for good con eceipt whereof is said GRANTEE to the following of	s hereby acknowl forever, all the ri described mining	he sum of Ten Dollars colledged, does hereby ght, title, and claim
MINING CLAIM:	AMC 428312, TN	I 29; Located Ir	1 Section 31, Tox	wnship 6N, Range 5W
		EX		EE NECESSARY RS 11-1133 and 11- 134 A-6
and year first above v	written. Signed, se			these presents the day e of:



THIS QUITCLAIM D	DEED, Executed this	Day of			
By the following party	y, hereinafter to as GRAN			D.	
Name: Whose Address is:	VPG, Inc. (Roderick Pra 36610 N 355 th Ave Wickenburg, AZ 85390-	t)	M DATE STAM		A MIS
To second party, herei	inafter referred to as GRA	ANTEE,		DEC -	AZ SER
Name: Whose Address is:	VPH LLC (Todd Beal) 36610 N 355th Ave Wickenburg, AZ 85390-	2092		Si 🔪 i	
(\$10.00), paid by the cremise, release and que which the said GRAN	the said GRANTOR, for GRANTEE, the receipt was itclaim unto the said GRATOR has in and to the for purtenances thereto in the	hereof is hereby ANTEE forever, llowing described	acknowledged, dall the right, title, all mining claim, a	f Ten Dolla oes hereby and claim	ırs
MINING CLAIM: A	MC 428313, TM 30; Lo	cated In Section	n 31, Township 6	N, Range 5	5W
		EXEMPT	SFER FEE NECE From ARS 11-11 RS 11-1134 A-6		
and year first above w	EOF, The said GRANTO rritten. Signed, sealed and ck Prat Signature	l delivered in the	-	sents the da	ι y
Personally known to r whose name is subscr	ck Prat me (or proved to me on the ibed to me within instrum d capacity, and that by his ent.	e me, ne basis of satisfa nent and acknowl	edged to me that instrument the pe	he executed	l th

JEANNE F. MORRIS
Notary Public - State of Arizona
YAMAPAI COUNTY
My Comm. Expires Oct. 2, 2018

THIS QUITCLAIM I	DEED, Executed this	Day of			
By the following part	y, hereinafter to as GRAN	•	M DATE STA	MD.	
Name: Whose Address is:	VPG, Inc. (Roderick Prat 36610 N 355th Ave Wickenburg, AZ 85390-2	t) .	M DATE STA		21h
To second party, here	inafter referred to as GRA	NTEE,			2016 DEC
Name: Whose Address is:	VPH LLC (Todd Beal) 36610 N 355 th Ave Wickenburg, AZ 85390-2	2092		=======================================	DEC - 7 A 9:
(\$10.00), paid by the remise, release and que which the said GRAN	the said GRANTOR, for GRANTEE, the receipt waitclaim unto the said GRAITOR has in and to the fol purtenances thereto in the	hereof is hereby ANTEE forever, llowing describe	acknowledged all the right, ti d mining claim	l, does her tle, and cl n, and	Ddllars⊋ reby aim
MINING CLAIM: A	AMC 428314, TM 31; Lo	cated In Section	n 31, Townshi	p 6N, Ra	nge 5W
		EXEMPT	SFER FEE NE From ARS 11 RS 11-1134 A-	l-1133 an	
and year first above v	REOF, The said GRANTO vritten. Signed, sealed and ick Prat Signature	delivered in the		presents tl	he day
Personally known to a whose name is subscr	ick Prat —— me (or proved to me on the ribed to me within instrum d capacity, and that by his ent. and official seal.	e basis of satisfatent and acknow signature on the	ledged to me the instrument the	nat he exec e person a	cuted the
Signature of Notary	<u>) </u>	Affiant Type of ID	Known CAHADI	Produce	- <u>()</u>
Notary Pacific - YAWAPA	F. MORRIS State of Arizona COUNTY ires Oct. 2, 2018			•	•



	~						
THIS QUITCLAIM	DEED, Executed	l this	Day of				
By the following par	ty, hereinafter to	as GRANTO	•		·		
	•		B	LM DATE ST	'AMP:		
Name:	VPG, Inc. (Roo	•			,	. •	
Whose Address is:	36610 N 355th	Ave			•••	21	1753
	Wickenburg, A	Z 85390-209	92		至	20115 [Z
To second party, her	einafter referred	to as GRAN	TEE,		PHOERIX, ARIZONA	DEC - 7 A 9: 2	
Name:	VDILLIC (To.	44 Dool)			>		
•	VPH LLC (Too 36610 N 355th	•			57	\triangleright	جوزات) د ۲۰۱۲ ک
Whose Address is:			00		S	<u>ہ</u> ۔	77
	Wickenburg, A	Z 83390-20;	92		Ď	2	Ë
(\$10.00), paid by the remise, release and quich the said GRA improvements and a MINING CLAIM:	quitclaim unto the NTOR has in and ppurtenances the	e said GRAN I to the follow reto in the Co	TEE foreve wing describ ounty of: M ted In Secti NO TRA EXEMP	r, all the right, bed mining claim aricopa, State	title, and m, and of: Arizo nip 6N, R ECESSA 11-1133 a	claim na, to ange:	wit: 5W
IN WITNESS WHE					presents	the da	ay
and year first above		sealed and de	livered in the	ne, presence of:			
Name: Roder	rick Prat	Signature:	Miller	<u>{</u>			
Personally known to whose name is subsc	rick Prat —— me (or proved to ribed to me with	in instrumen	e, pasis of satis t and acknow	wledged to me	that he ex	ecuted	d the
same in his authorize executed the instrum		nat by his sig	gnature on the	ne instrument tl	ne person	acted.	,
WITNESS my hand							
Jenne FM			Affiant	Known	Produc	ed ID	
}							
Signature of Notary			Type of I	D CANADI	A4 7	4,	

JEANNE F. MORRIS

Notary Public - State of Arizona

YAVAPAI COUNTY

My Comm. Expires Oct. 2, 2018

OTHE CLAIM DEED


	QUITCE			
THIS QUITCLAIM	DEED, Executed this	Day of	•	
By the following par	ty, hereinafter to as GRAN	-		SANGD.
Name:	VPG, Inc. (Roderick Prat		LM DATE ST	AIVIP:
Whose Address is:	36610 N 355 th Ave	,		
Wiloso I Radicos Is.	Wickenburg, AZ 85390-2	2092		
To second party, her	einafter referred to as GRA	NTEE,		M AZ STATE SFFIC IIII DEC - T A 9: 2 PHIENIX, ARIZONA
Name:	VPH LLC (Todd Beal)			
Whose Address is:	36610 N 355th Ave	2000		(C) 4 F
	Wickenburg, AZ 85390-2	2092		2 TO:
which the said GRA improvements and approvements and approvements.	nuitclaim unto the said GRANTOR has in and to the follopurtenances thereto in the AMC 428317, TM 36; Lownship 6N, Range 6W	lowing describ County of: Ma	ed mining clai aricopa, State	m, and of: Arizona, to wit:
		EXEMP	NSFER FEE N From ARS 1 ARS 11-1134	11-1133 and 11-
and year first above	REOF, The said GRANTO written. Signed, sealed and rick Prat Signature:	delivered in th		_
STATE OF COUNTY OF	ARIZONA MARICOPA			
On 12/6/201		me,		
* *	rick Prat —	. 1	C4	> 4 1 41
-	me (or proved to me on the ribed to me within instrum		•	, =
	ed capacity, and that by his		•	
executed the instrum				To be read a second
WITNESS my hand	and official seal.			
LoveFr	newy	Affiant	Known	Produced ID

Affiant_

Known

Type of ID CAMADIAN

Produced ID -




Signature of Notary

QUIT CLA	IM DEE	D			
DEED, Executed this	Day of				
ty, hereinafter to as GRANT	OR,	BLM DATE S	STAMP:		
36610 N 355 th Ave)		2016 DE	
einafter referred to as GRAN	NTEE,		><		
				A 9: 27	VE) FFICE
GRANTEE, the receipt who uitclaim unto the said GRANTOR has in and to the follows:	ereof is her NTEE fore owing desc	reby acknowled ver, all the righ ribed mining cl	lged, does t, title, an aim, and	herel d clai	n m
	ated In Se	ction 31, Town	iship 6N,	Rang	e 5W
	EXEM	PT From ARS	S 11-1133		11-
written. Signed, sealed and o				its the	day
ARIZONA MARICOPA	Pi				
	DEED, Executed this ty, hereinafter to as GRANT VPG, Inc. (Roderick Prat) 36610 N 355th Ave Wickenburg, AZ 85390-20 einafter referred to as GRANT VPH LLC (Todd Beal) 36610 N 355th Ave Wickenburg, AZ 85390-20 et the said GRANTOR, for grant GRANTEE, the receipt who witclaim unto the said GRANTOR has in and to the follow opurtenances thereto in the Country of the	DEED, Executed this ty, hereinafter to as GRANTOR, VPG, Inc. (Roderick Prat) 36610 N 355th Ave Wickenburg, AZ 85390-2092 einafter referred to as GRANTEE, VPH LLC (Todd Beal) 36610 N 355th Ave Wickenburg, AZ 85390-2092 t the said GRANTOR, for good consider GRANTEE, the receipt whereof is here uitclaim unto the said GRANTEE foreint to the following description of the County	WPG, Inc. (Roderick Prat) 36610 N 355th Ave Wickenburg, AZ 85390-2092 einafter referred to as GRANTEE, VPH LLC (Todd Beal) 36610 N 355th Ave Wickenburg, AZ 85390-2092 et the said GRANTOR, for good consideration and the GRANTEE, the receipt whereof is hereby acknowled uitclaim unto the said GRANTEE forever, all the righ NTOR has in and to the following described mining clopurtenances thereto in the County of: Maricopa, State AMC 428318, TM 37; Located In Section 31, Town winship 6N, Range 6W NO TRANSFER FEE EXEMPT From ARS 1137 by ARS 11-1134 REOF, The said GRANTOR has signed and sealed the written. Signed, sealed and delivered in the presence of the circk Prat Signature:	the said GRANTOR, for good consideration and the sum of T GRANTEE, the receipt whereof is hereby acknowledged, does uitclaim unto the said GRANTEE forever, all the right, title, an NTOR has in and to the following described mining claim, and opurtenances thereto in the County of: Maricopa, State of: Ariz AMC 428318, TM 37; Located In Section 31, Township 6N, vnship 6N, Range 6W NO TRANSFER FEE NECESS EXEMPT From ARS 11-1133 1137 by ARS 11-1134 A-6 REOF, The said GRANTOR has signed and sealed these present written. Signed, sealed and delivered in the presence of: ARIZONA	DEED, Executed this Day of ty, hereinafter to as GRANTOR, BLM DATE STAMP: VPG, Inc. (Roderick Prat) 36610 N 355th Ave Wickenburg, AZ 85390-2092 einafter referred to as GRANTEE, VPH LLC (Todd Beal) 36610 N 355th Ave Wickenburg, AZ 85390-2092 t the said GRANTOR, for good consideration and the sum of Ten Do GRANTEE, the receipt whereof is hereby acknowledged, does heret uitclaim unto the said GRANTEE forever, all the right, title, and clain NTOR has in and to the following described mining claim, and opurtenances thereto in the County of: Maricopa, State of: Arizona, AMC 428318, TM 37; Located In Section 31, Township 6N, Rang wiship 6N, Range 6W NO TRANSFER FEE NECESSARY EXEMPT From ARS 11-1133 and 1137 by ARS 11-1134 A-6 REOF, The said GRANTOR has signed and sealed these presents the written. Signed, sealed and delivered in the presence of: cick Prat Signature: ARIZONA


JEANNE F. MORRIS
Notary Public - State of Arizona
YAVAPAI COUNTY
My Comm. Expires Oct. 2, 2018

•	_				
THIS QUITCLAIM	DEED, Executed this	Day of		•	
By the following part	y, hereinafter to as GRAN	•		n.	
Name: Whose Address is:	VPG, Inc. (Roderick Prata 36610 N 355th Ave Wickenburg, AZ 85390-2	t)	BLM DATE STAM		<u>;</u> ;
To second party, here	inafter referred to as GRA	NTEE,		DEC - 7	AZS:
Name: Whose Address is:	VPH LLC (Todd Beal) 36610 N 355th Ave Wickenburg, AZ 85390-2	2092		2016 DEC - T A 9: 2 PHOERIX, ARIZONA	
(\$10.00), paid by the remise, release and q which the said GRAN	the said GRANTOR, for GRANTEE, the receipt we witclaim unto the said GRANTOR has in and to the follower tenances thereto in the	hereof is here ANTEE forev llowing descr	eration and the sum of the by acknowledged, down, all the right, title, ibed mining claim, a	of Ten Doll loes hereby , and claim nd	7 1
MINING CLAIM: A 6N, Range 6W	AMC 428319, TM 39 as A	Amended; Lo	ocated In Section 36	i, Townshi	i p
		EXEM	ANSFER FEE NECE PT From ARS 11-1: ARS 11-1134 A-6		i -
and year first above v	REOF, The said GRANTO vritten. Signed, sealed and ick Prat Signature	delivered in		sents the d	ay
Personally known to whose name is subscr	before ick Prat before ick Prat before me (or proved to me on the ribed to me within instrumed capacity, and that by his ent.	e basis of sati	owledged to me that the instrument the pe	he execute	ed the l,
Signature of Notary		_	HATCHHAD DI.	T.O.	,




THIS QUITCLAIM	DEED, Executed this	Day of		
By the following par	ty, hereinafter to as C	· ·	A IN AMERICANA	n.
Name: Whose Address is:	VPG, Inc. (Roderic 36610 N 355 th Ave Wickenburg, AZ 85	k Prat)	I DATE STAM	2 2
To second party, here	einafter referred to as	GRANTEE,		AŽEO DEC -
Name: Whose Address is:	VPH LLC (Todd Bo 36610 N 355th Ave Wickenburg, AZ 85	•		M AZ STATE OFFICE
paid by the GRANT quitclaim unto the sa and to the following of: Maricopa, State MINING CLAIM:	EE, the receipt where id GRANTEE forever described mining classes. Arizona, to wit:	of is hereby acknowled er, all the right, title, and	edged, does here and claim which t and appurtenan	of Ten Dollars (\$10.00), by remise, release and the said GRANTOR has aces thereto in the Count
Range 6W				
				ESSARY 1133 and 11-1137 by AR
first above written. S	Signed, sealed and del	NTOR has signed and livered in the presence ature:		esents the day and year
Personally known to name is subscribed t	rick Prat o me (or proved to me o me within instrume	nt and acknowledged	to me that he ex	to be the person whose ecuted the same in his l, executed the instrumen
WITNESS my hand Signature of Notary	and official seal.	Affiant Type of ID		Produced ID
Not	ANNE F. MORRIS ary Pathic - State of Arizona YAVAPAI COUNTY Comm. Expires Oct. 2, 2018			

THIS QUITCLAIM I	DEED, Executed this	Day of				
By the following part	ry, hereinafter to as GRAN	TOR,				
Name: Whose Address is:	VPG, Inc. (Roderick Prat) 36610 N 355 th Ave Wickenburg, AZ 85390-2		BLM DATE STA	AMP: PHOENIX, ADIZONA	2016 DEC -	ZLM AZ S
To second party, here	einafter referred to as GRA	NTEE,		<u>></u>		
Name: Whose Address is:	VPH LLC (Todd Beal) 36610 N 355 th Ave Wickenburg, AZ 85390-2	2092		NOZONA	A 9:27	OFFICE CE
(\$10.00), paid by the remise, release and que which the said GRAN	t the said GRANTOR, for g GRANTEE, the receipt wh uitclaim unto the said GRA NTOR has in and to the foll opurtenances thereto in the	nereof is her NTEE fore owing desc	eby acknowledged ver, all the right, t ribed mining clain	d, does he title, and o n, and	ereby claim	
MINING CLAIM: A 6N, Range 6W	AMC 428321, TM 42; Loc	cated In Sec	ction 36 and Sect	ion 35, T	owns	hip
		EXEM	ANSFER FEE NI IPT From ARS 1 y ARS 11-1134 A	1-1133 aı		-
and year first above v	REOF, The said GRANTOI written. Signed, sealed and ick Prat Signature:	delivered in		presents	the da	ıy
Personally known to whose name is subscr	ick Prat me (or proved to me on the ribed to me within instrume d capacity, and that by his ent.	me, basis of sa ent and ackr	nowledged to me to the instrument th	that he exemple person Produce	ecuted, acted,	d the
Signature of Notary		Type of	FID CAMADIA	AN I	Z, D.	_



THIS QUITCLAIM DEED, Executed this Day of By the following party, hereinafter to as GRANTOR, **BLM DATE STAMP:** Name: VPG, Inc. (Roderick Prat) Whose Address is: 36610 N 355th Ave Wickenburg, AZ 85390-2092 To second party, hereinafter referred to as GRANTEE. Name: VPH LLC (Todd Beal) Whose Address is: 36610 N 355th Ave Wickenburg, AZ 85390-2092 WITNESSETH, That the said GRANTOR, for good consideration and the sum of Ten Dollars (\$10.00), paid by the GRANTEE, the receipt whereof is hereby acknowledged, does hereby remise, release and quitclaim unto the said GRANTEE forever, all the right, title, and claim which the said GRANTOR has in and to the following described mining claim, and improvements and appurtenances thereto in the County of: Maricopa, State of: Arizona, to wit: MINING CLAIM: AMC 428322, TM 43; Located In Section 36 and Section 35, Township 6N. Range 6W NO TRANSFER FEE NECESSARY EXEMPT From ARS 11-1133 and 11-1137 by ARS 11-1134 A-6 IN WITNESS WHEREOF, The said GRANTOR has signed and sealed these presents the day and year first above written. Signed, sealed and delivered in the presence of: Roderick Prat Name: Signature: STATE OF **ARIZONA** こののロンカー **MARICOPA** COUNTY OF 16/2016 On before me. Appeared Roderick Prat Personally known to me (or proved to me on the basis of satisfactory evidence) to be the person whose name is subscribed to me within instrument and acknowledged to me that he executed the same in his authorized capacity, and that by his signature on the instrument the person acted. executed the instrument. VITNESS my hand and official seal. Affiant Known Produced ID

Type of ID CPHADIAN



Signature of Notary

10/2/2018 My Commission Expires:

	2				
THIS QUITCLAIM	DEED, Executed this	Day of			
By the following par	ty, hereinafter to as GRANT	-			
		BI	LM DATE STA	MP:	
Name:	VPG, Inc. (Roderick Prat)				27
Whose Address is:	36610 N 355 th Ave	200		£	2016 2016
4	Wickenburg, AZ 85390-20	192			AZ DEC
To second party, here	einafter referred to as GRAN	NTEE,		PHOENIX. ARIZONA	AZ STAT
Name:	VPH LLC (Todd Beal)			ARI	سرباب
Whose Address is:	36610 N 355th Ave			70	
	Wickenburg, AZ 85390-20	092		A A	FFICE
•					ini
remise, release and q which the said GRA	GRANTEE, the receipt who uitclaim unto the said GRANTOR has in and to the follopurtenances thereto in the Communication of the Communic	NTEE forever owing describe	, all the right, tit ed mining claim,	le, and o , and	claim
MINING CLAIM: 6N, Range 6W	AMC 428323, TM 44; Loc	ated In Section	on 25 and Sectio	on 26, T	'ownship
		EXEMPT	NSFER FEE NEO From ARS 11- ARS 11-1134 A-O	-1133 a	
	REOF, The said GRANTOR			resents	the day
	written. Signed, sealed and d	lelivered in the	e presence of:		
Name: Roder	rick Prat Signature:_	filler	в		
Personally known to whose name is subsc	rick Prat me (or proved to me on the ribed to me within instrume ad capacity, and that by his s	basis of satisf nt and acknow	vledged to me the	at he ex	ecuted the
WITNESS my hand	and official seal.				_
	1000	Affiant	Known	Produc	
Signature of Notary		Type of II	CAMADIAH	1 T.	0

JEANNE F. MORRIS
Notary Patric - State of Arizona
YAMAPAI COUNTY
My Comm. Expires Oct. 2, 2018

	QUIT CLE	TIVI DEL			
THIS QUITCLAIM	DEED, Executed this	Day of			
By the following par	ty, hereinafter to as GRAN	ΓOR,	BLM DATE STAN	MP•	
Name: Whose Address is:	VPG, Inc. (Roderick Prat) 36610 N 355 th Ave Wickenburg, AZ 85390-2		DEM DATE STA	2	
To second party, here	einafter referred to as GRA	NTEE,		DEC - 7 EMIX. A	AZ ST
Name: Whose Address is:	VPH LLC (Todd Beal) 36610 N 355 th Ave Wickenburg, AZ 85390-2	2092		HJEHIX, ARIZONA	ATE OFFICE
(\$10.00), paid by the remise, release and quich the said GRAN	t the said GRANTOR, for good GRANTEE, the receipt who witclaim unto the said GRANTOR has in and to the follow opurtenances thereto in the	nereof is her NTEE fore owing desc	reby acknowledged, ever, all the right, titl cribed mining claim,	does hereb le, and clair and	n n
MINING CLAIM:	AMC 428324, TM 45; Loc	cated In Se	ction 25, Township	6N, Rang	e 6W
		EXEM	RANSFER FEE NEC IPT From ARS 11- by ARS 11-1134 A-6	1133 and 1	1-
and year first above	REOF, The said GRANTO written. Signed, sealed and rick Prat Signature:	delivered in	-	resents the	day
Personally known to whose name is subsc	ARIZONA MARICOPA before rick Prat me (or proved to me on the ribed to me within instrume ed capacity, and that by his	me, e basis of sa ent and ack	nowledged to me that	at he execut	ted the

Affiant

Known

Type of ID CAMADIAN

Produced ID ~


JEANNE F. MORRIS
Notary Public - State of Arizona
YAWAPAI COUNTY
My Comm. Expires Oct. 2, 2018

WITNESS my hand and official seal.

executed the instrument.

Signature of Notary

			•			
THIS QUITCLAIM	DEED, Execute	ed this	Day of		•	
By the following part	ty, hereinafter t	o as GRANTO	•			
Name: Whose Address is:	VPG, Inc. (Ro 36610 N 355 th Wickenburg,	¹ Ave		M DATE ST		2016 2016
To second party, here	einafter referred	l to as GRAN	TEE,			M AZ
Name: Whose Address is:	VPH LLC (To 36610 N 355 th Wickenburg,	Ave AZ 85390-209			PHOENIX, ANIZON	STATE OFF
WITNESSETH, That (\$10.00), paid by the remise, release and q which the said GRAN improvements and approvements and approvements.	GRANTEE, th uitclaim unto th NTOR has in an	e receipt when ne said GRAN nd to the follow	reof is hereby TEE forever, wing described	acknowledg all the right, I mining cla	ed, does h title, and im, and	ereby ''' claim
MINING CLAIM: A 6N, Range 6W	AMC 428325,	ГМ 46; Loca	ted In Section	a 25 and Sec	ction 26, T	'ownship
			EXEMPT	SFER FEE N From ARS RS 11-1134	11-1133 a	
IN WITNESS WHEI and year first above v Name: Roder	REOF, The said written. Signed, ick Prat	GRANTOR sealed and de Signature:	has signed and elivered in the	d sealed thes presence of:	e presents	the day
Personally known to whose name is subscr same in his authorize executed the instrume	ick Prat me (or proved to ribed to me with d capacity, and cant.	hin instrument that by his sig	e, asis of satisfact t and acknowl	edged to me	that he ex	ecuted the
WITNESS my hand a	and official seal	· ·	Affiant	_Known	Produc	ed ID
Signature of Notom			Tyma of ID	10000	In it in	



THIS QUITCLAIM DEED, Executed this Day of By the following party, hereinafter to as GRANTOR. **BLM DATE STAMP:** Name: VPG, Inc. (Roderick Prat) Whose Address is: 36610 N 355th Ave Wickenburg, AZ 85390-2092 To second party, hereinafter referred to as GRANTEE. Name: VPH LLC (Todd Beal) Whose Address is: 36610 N 355th Ave Wickenburg, AZ 85390-2092 WITNESSETH, That the said GRANTOR, for good consideration and the sum of Ten Dollars (\$10.00), paid by the GRANTEE, the receipt whereof is hereby acknowledged, does hereby remise, release and quitclaim unto the said GRANTEE forever, all the right, title, and claim which the said GRANTOR has in and to the following described mining claim, and improvements and appurtenances thereto in the County of: Maricopa, State of: Arizona, to wit: MINING CLAIM: AMC 428326, TM 47; Located In Section 26, Township 6N, Range 6W NO TRANSFER FEE NECESSARY EXEMPT From ARS 11-1133 and 11-1137 by ARS 11-1134 A-6 IN WITNESS WHEREOF, The said GRANTOR has signed and sealed these presents the day and year first above written. Signed, sealed and delivered in the presence of: Name: Roderick Prat Signature: STATE OF ARIZONA VAN BORI **COUNTY OF MARICOPA** 12/10/2016 before me, On Appeared Roderick Prat Personally known to me (or proved to me on the basis of satisfactory evidence) to be the person whose name is subscribed to me within instrument and acknowledged to me that he executed the same in his authorized capacity, and that by his signature on the instrument the person acted, executed the instrument. WITNESS my hand and official seal.

Affiant

Known

Type of ID CAMADIAN

Produced ID *



*METYNOW

Signature of Notary

THIS QUITCLAIM I	DEED, Execute	a tnis 1	Day of		
By the following part	y, hereinafter to	as GRANTOI	•		
Name: Whose Address is:	VPG, Inc. (Ro 36610 N 355 th Wickenburg, A	•		A DATE STA	2.3
To second party, here	inafter referred	to as GRANT	EE,		SUP DEC TW VX S
Name: Whose Address is: WITNESSETH, That (\$10.00), paid by the remise, release and question the said GRAN improvements and approvements and approvements.	the said GRAN GRANTEE, the uitclaim unto th NTOR has in an	Ave AZ 85390-2092 NTOR, for good e receipt where e said GRANT d to the follow	l consideration of is hereby a EE forever, a ng described	acknowledged all the right, ti mining claim	APIZON A POLICE i, does hereby itle, and claim n, and
MINING CLAIM: A 26, Township 6N, R		ΓM 48 as Ame	nded; Locat	ed In Section	25 and Section
		•	EXEMPT I	SFER FEE NE From ARS 11 RS 11-1134 A-	l-1133 and 11-
IN WITNESS WHER and year first above v Name: Roder					presents the day
STATE OF COUNTY OF On Appeared Roder Personally known to whose name is subscreame in his authorize executed the instrume WITNESS my hand a	ick Prat me (or proved to ribed to me with d capacity, and ent. and official seal	nin instrument a that by his sign	sis of satisfac	edged to me th	nat he executed the
Signature of Notary			Type of ID	CAMADI	A T.D
Notary Pad YAM	E F. MORRIS NC - State of Arizona APAI COUNTY Expires Oct. 2, 2018				

THIS QUITCLAIM	DEED, Executed this	Day of			
By the following part	y, hereinafter to as GRANT	OR, BLM DATE STA	MP•		
Name: Whose Address is:	VPG, Inc. (Roderick Prat) 36610 N 355th Ave Wickenburg, AZ 85390-20			2016 DEC	SLM AZ STATI
To second party, here	einafter referred to as GRAN	NTEE,	₩X. A	[-]	STA
Name: Whose Address is:	VPH LLC (Todd Beal) 36610 N 355 th Ave Wickenburg, AZ 85390-20	092	PHOENIX, ARIZONA	A 9: 2b	VED IC OFFICE
(\$10.00), paid by the remise, release and q which the said GRAN	GRANTEE, the receipt who uitclaim unto the said GRANTOR has in and to the follows:	ood consideration and the sum ereof is hereby acknowledged, NTEE forever, all the right, title owing described mining claim, County of: Maricopa, State of:	does he le, and c and	ereby claim	
MINING CLAIM: A 26, Township 6N, R		nended; Located In Section 2	25 and 8	Sectio	n
		NO TRANSFER FEE NEC EXEMPT From ARS 11- 1137 by ARS 11-1134 A-6	1133 ar		
and year first above v	REOF, The said GRANTOR written. Signed, sealed and dick Prat Signature:	has signed and sealed these preletivered in the presence of:	resents 1	the day	y .
Personally known to whose name is subscr	ribed to me within instrument d capacity, and that by his sitent. and official seal.	ne, basis of satisfactory evidence) nt and acknowledged to me tha ignature on the instrument the	at he exe	ecuted acted,	
Signature of Notary		Type of ID CANADIAN	7.1		

JEANNE F. MORRIS
Notary Public - State of Arizona
YAVAPAI COUNTY
My Comm. Expires Oct. 2, 2018

THIS QUITCLAIM	DEED, Executed this	Day of				
By the following par	ty, hereinafter to as GRAN	-				
Name: Whose Address is:	VPG, Inc. (Roderick Prat 36610 N 355th Ave Wickenburg, AZ 85390-2	()	BLM DATE ST	AMPºHOENIX. ARIZONA	- 2016 DEC - 7	JEM AZ S
To second party, here	einafter referred to as GRA	NTEE,		ARI	-	
Name: Whose Address is:	VPH LLC (Todd Beal) 36610 N 355th Ave Wickenburg, AZ 85390-2	2092		ANOZ	9:26	ATTOFFICE !
(\$10.00), paid by the remise, release and q which the said GRAN	t the said GRANTOR, for g GRANTEE, the receipt wh uitclaim unto the said GRA NTOR has in and to the foll opurtenances thereto in the	hereof is here ANTEE forevo lowing descri	by acknowledge er, all the right, t bed mining clair	d, does he title, and c m, and	ereby claim	
MINING CLAIM: A 6N, Range 6W	AMC 428329, TM 50 as A	mended; Lo	cated In Section	n 25, Tow	nship	
		EXEMP	ANSFER FEE NI T From ARS 1 ARS 11-1134 A	1-1133 ar		
and year first above v	REOF, The said GRANTOI written. Signed, sealed and ick Prat Signature:	delivered in t	and sealed these he presence of:	presents t	the day	
Personally known to whose name is subscribed in his authorized executed the instrumed WITNESS my hand a Signature of Notary (SEAL)	me (or proved to me on the ribed to me within instrume d capacity, and that by his sent. and official seal.	me, basis of satisent and acknosignature on t Affiant	wledged to me ti	hat he exe e person a Produce	ecuted to acted, ed ID	n he
Notary Pa	MCC - State of Arizona MPAI COUNTY					

My Commission Expires:

THIS QUITCLAIM	DEED, Executed this	Day of				
By the following part	y, hereinafter to as GRANT	OR,				
		В	LM DATE ST	AMP:		
Name:	VPG, Inc. (Roderick Prat)					5.7
Whose Address is:	36610 N 355 th Ave			Ŧ	2016	E K
	Wickenburg, AZ 85390-20	092		30		D
To second party, here	inafter referred to as GRAN	ITEE,		PHOENIX, ARIZONA	DEC - 7 A 9: 26	STA
Name:	VPH LLC (Todd Beal)			72	>	ارن چارنا
Whose Address is:	36610 N 355th Ave			1Z(~	OF.
Whose Hadress is.	Wickenburg, AZ 85390-20	102		Z	ربد	OFFICE
	Wiekenburg, AZ 83390-20	192		حز	6	iri
which the said GRAN improvements and ap	GRANTEE, the receipt when alternative of the said GRANTOR has in and to the follow purtenances thereto in the CAMC 428330, TM 51 as An	NTEE forever wing describ county of: Ma	r, all the right, to bed mining clain aricopa, State o	itle, and n, and of: Ariz o	claim ona, to	wit:
on, Range ow		•	t	•		
		EXEMP	NSFER FEE NI F From ARS 1: ARS 11-1134 A	1-1133 :		l -
IN WITNESS WHER and year first above w Name: Roderi	EOF, The said GRANTOR ritten. Signed, sealed and deck Prat Signature:	has signed a elivered in the	nd sealed these he presence of:	presents	the d	ay
STATE OF	ARIZONA					
COUNTY OF \	MARICOPA VAVAR	Ai				
On 12/16/2011	before m	ne,				
Appeared Roderic	ck Prat		,			
whose name is subscri	ne (or proved to me on the bed to me within instrumen capacity, and that by his signal.	t and acknow	vledged to me th	nat he ex	recute	d the
WITNESS my hand a	· ·					
June 5	S New Seal.	Affiant	Vnorr	D J.	- 1 TF	
Signature of Notary			Known CANADI	_Produc	ced ID	
		T Abe of IT	~ 1410(AP) 1	1IA		-
1 13/ NEXT III INCINY PROBE.	F. MORRIS State of Arizona COUNTY					

name:

VPG, Inc. (Roderick Prat) 510 N 355th Ave

Whose Address is:

....ckenburg, AZ 85390-2092

To second party, hereinafter referred to as GRANTEE,

Name:

VPH LLC (Todd Beal)

Whose Address is:

36610 N 355th Ave

Wickenburg, AZ 85390-2092

WITNESSETH, That the said GRANTOR, for good consideration and the sum of Ten Dollars (\$10.00), paid by the GRANTEE, the receipt whereof is hereby acknowledged, does hereby remise, release and quitclaim unto the said GRANTEE forever, all the right, title, and claim which the said GRANTOR has in and to the following described mining claim, and improvements and appurtenances thereto in the County of: **Maricopa**, State of: **Arizona**, to wit:

MINING CLAIM: AMC 428331, TM 52; Located In Section 31 and Section 30, Township 6N, Range 5W

NO TRANSFER FEE NECESSARY **EXEMPT From ARS 11-1133 and 11-1137 by ARS 11-1134 A-6**

IN WITNESS	WHEREOF, The said	GRANTOF	R has signed and sealed these prese	ents the day
and year first	above written. Signed,	sealed and	delivered in the presence of:	,
Name:	Roderick Prat		Ettelat	

STATE OF COUNTY OF

ARIZONA

MARICOPA VAVARAI

On 12/6/2016

before me,

Appeared

Roderick Prat

Personally known to me (or proved to me on the basis of satisfactory evidence) to be the person whose name is subscribed to me within instrument and acknowledged to me that he executed the same in his authorized capacity, and that by his signature on the instrument the person acted, executed the instrument.

WITNESS my hand and official seal.

Simbly of Notario

Type of ID

Known Produced ID


Signature of Notary

JEANNE F. MORRIS
Notary Public - State of Arizona
YAVAPAI COUNTY
My Comm. Expires Oct. 2, 2018

My Commission Expires: 10/2/2018

RECEIVED
LM AZ STATE OFFICE
2016 DEC - 7 A 9: 21

	, -			
THIS QUITCLAIM	DEED, Executed this	Day of		
By the following part	ty, hereinafter to as GRAN	NTOR,		
Name: Whose Address is:	VPG, Inc. (Roderick Pra 36610 N 355th Ave Wickenburg, AZ 85390-	ut)	LM DATE STAMP:	ଷ
To second party, here	einafter referred to as GRA	ANTEE,	□ 2 3	
Name: Whose Address is:	VPH LLC (Todd Beal) 36610 N 355th Ave Wickenburg, AZ 85390-		THUENIX. AKIZUNA	
(\$10.00), paid by the remise, release and quantum which the said GRAN	the said GRANTOR, for GRANTEE, the receipt we witclaim unto the said GRANTOR has in and to the followrenances thereto in the	hereof is hereby ANTEE forever llowing describe	y acknowledged, does, , all the right, title, ar ed mining claim, and	Cen Dollars s hereby nd claim
MINING CLAIM: A 6N, Range 5W	AMC 428332, TM 53; Lo	cated In Section	on 30 and Section 31	, Township
		EXEMPT	ISFER FEE NECESS From ARS 11-1133 RS 11-1134 A-6	
and year first above v	EOF, The said GRANTO ritten. Signed, sealed and ck Prat Signature:	delivered in the	nd sealed these preser	its the day
STATE OF COUNTY OF On Dacambo Appeared Roderi Personally known to r	001010	me,	actory evidence) to be	the nerson
wnose name is subscr	ibed to me within instrumed to to me within instrumed that by his	ent and acknow	ledged to me that he	executed the
WITNESS my hand a				
Signature of Notary		Affiant	Known Production	
1				



United States Department of the Interior Bureau of Land Management

Receipt

DIV OF LANDS, MINRLS & ENERGY ONE N CENTRAL AVE PHOENIX, AZ 85004 -4427

Phone: 602-417-9200

No:

3716836

Transaction #: 3821882

Date of Transaction: 12/07/2016

CUSTOMER:

VULTURE PEAK GOLD INC

36610 N 355TH AVE


WICKENBURG,AZ 85390-2092 US

LINE #	QTY	DESCRIPTION	REMARKS	UNIT PRICE	TOTAL
1	1.00	LOCATABLE MINERALS / MINING CLAIMS- NOT NEW-UNADJUD,ONE AUTH NO. ONLY / MINING CLAIM MONEY RECEIVED CASES: AMC424817/\$490.00	TRF (49)	- n/a -	490.00
			TOTA	AL:	\$490.00

	A-0	PAYMENT INFORMATION		
1	AMOUNT:	490.00	POSTMARKED:	N/A
	TYPE:	CHECK .	RECEIVED:	12/07/2016
	CHECK NO:	1053		
	C	VPH LLC BEAL, TODD 36610 N 355TH AVE WICKENBURG AZ 85390-2092 US		

REMARKS	

This receipt was generated by the automated BLM Collections and Billing System and is a paper representation of a portion of the official electronic record contained therein.



NOTICE!!

These documents have been scanned!

Do not place un-scanned documents beneath this notice!

Do not remove this notice from this file!

GPO Jacket No. 560-102 Print Order 61540 Rise Business Services, LLC Job=AZ15 5/10/2019



Box Number= AZ15036



Claim Begin-End: AMC425238-AMC425241

4 Miscellaneous



NO DOCUMENTS FOUND

NO DOCUMENTS FOUND NO DOCUMENTS FOUND

NOTICE!!

These documents have been scanned!

Do not place un-scanned documents beneath this notice!

Do not remove this notice from this file!

GPO Jacket No. 560-102 Print Order 61540 Rise Business Services, LLC Job=AZ15 5/10/2019



Box Number = AZ15036



Claim Begin-End: AMC425238-AMC425241

5 Annual Filings



Form 3830-5 (June 2014)

AMC 424817 424885 424955 425055

UNTIED STATES DEPARTMENT OF THE INTERIOR BUREAU OF LAND MANAGEMENT

MAINTENANCE FEE PAYMENT FORM FOR LODE CLAIMS, MILL SITES, AND TUNNEL SITES

428309

425238

Remitter Name:

VPH LLC

Mailing Address:

36610 N 355th Ave

Wickenburg, AZ 85390-2092

Check here if this is a change of address.

FOR COUNTY RECORDER'S USE

ENTERED AUG 3 1 2018

No. of claims/sites 49 x \$155 per claim/site

Total due BLM \$7,595.00

The maintenance fee may be paid by cash, check, money order, Bureau of Land Management (BLM) Declining Deposit Account, or credit card (VISA, American Express, Discover, or MasterCard). Payments must be remitted to the BLM State Office where your claim or site is recorded and received on or before September 1. If the payment is mailed, the envelope must be postmarked by a bona fide delivery service on or before September 1 and received at the proper BLM State Office within 15 calendar days after the due date. Payments may also be made by telephone using a credit card. A complete listing of BLM State Offices with their addresses and phone numbers can be found at the proper december 1.

2. The maintenance fee for the following claim(s)/site(s) applies to the assessment year 2019.

CLAIM/SITE NAME	BLM SI	ERIAL NO.
TM 1	424817	
TM 2	424818	
TM 3	424885	
TM 4	424819	T 2 5
TM 5	424820	PH0
TM 6	424821	E A NR
TM 7	424822	X.
TM 8	424823	D T TE
TM 9	424824	OFFIC OFFIC DIZ: 2
Continued on page 1A)		D D O

CLAIM/SITE NAME	BLM SERIAL NO.
TM 10	424825
TM 11	424826
TM 12	424955
TM 13	424956
TM 14	424957
TM 15	424958
TM 16	424959
TM 17	424960
TM 18	425055
TM 19	425056
TM 20	425057
TM 21	425058
TM 22	425238
TM 23	425239
TM 24	425240
TM 25	425241
TM 26	428309
TM 27	428310 PP 2 2 2 2 2 2 2 2 2 2 2 2 2 2 2 2 2 2
TM 28	428311
TM 29	428311 Z 6 Z RECEIVED A 28312 A 28312
TM 30	428313
TM 31	428313 R T O O O O O O O O O O O O O O O O O O
TM 32	428315
TM 33	428316
TM 36	428317
TM 37	428318
TM 39	428319
TM 40	428320
TM 42	428321

CLAIM/SITE NAME	BLM SERIAL NO.
TM 43	428322
TM 44	428323
TM 45	428324
TM 46	428325
TM 47	428326
TM 48	428327
TM 49	428328
TM 50	428329
TM 51	428330
TM 52	428331
TM 53	428332

PHOENIX, ARIZONA

Re:

2019 Maintenance Fee Payment for Vulture Mine Claims

Attention:

Wendy Chalker

Dear Wendy:

Attached is the 2019 Annual Claim Maintenance Form for Vulture Mine. This form is required to be delivered to BLM prior to August 31, 2018 along with \$7,595.00 for the claims to be valid beginning September 1, 2018.

In 2018 I verified that all Quit Claim Deeds transferring ownership of the TM Claims to VPH LLC are properly on record with Maricopa County. I currently verified that all claims are properly on record with BLM, and that the claim status is 'Active' and current. Thus, all claim holdings 'conform' to valid ownership.

My billable hours for performing this task is gratis no charge. Next year I will bill for \$300 for the 2020 Maintenance Fees preparation..

Sincerely,

Jamieson Van Eaton 34 Northridge Circle Wickenburg, AZ 85390

Cell 928-231-2148 jamiesonvaneaton@gmail.com

PHOENIX, ARIZONA

ø

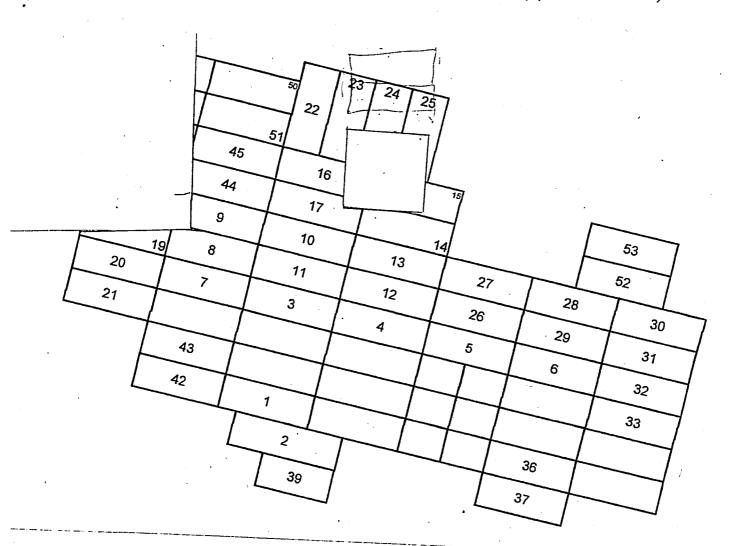
NO. OF CLAIMS

AMOUNT RECEIPT NO.

NIT.

** RI \1-ASO**

Vulture Mi TM Claims Staked Over Exist. (Senior Claims)



TM C	<u>Claim</u>	Percent <u>Reduction</u>		ne Acres Intact
8 **	(RR)	4 %	20	
14 **	(LH)A	7 %	. 19	
15 **	(LH)A	52 %	10	AUG AUG
16 **	(LH)A	26 %	15	STA 6 30
17 **	(LH)A	5 %	20	
18 **	(RR)	100 %	0	R. TO ECC
19 **	(RR)	50 %	10	IVED TE OFFICE ARIZONA
23 **	(LH)A	9 %	19	2 2 10 10 10 10 10 10 10 10 10 10 10 10 10
24 **	(LH)A	53 %	10	2 m
25 **	(LH)A	59 %	7	Notes:
39 **	(HP5)A	26 %	15	Numbers Rounded Nearest Whole Number
46 **	(RR)	95 %	1	* Staked over a Senior Lode Claim
47 **	(RR)	100 %	0	** Staked over a Senior Placer Claim
48 *	(Red Rock)A	5 %	20	A TM Claim Amended
48 **	(RR)	95 %	0	RR Road Runner Prospector Club
49 *	(HP3)A	10 %	18	LH Last Hope (Van Eaton-Wentz)
49 **	(RR)	87 %	0	HP5 (Van Eaton)
50 *	(HP3, Red Rock)A	86 %	3 .	HP3 (Scott)
51 *	(Red Rock)A	45 %	11	Red Rock (Van Eaton)

TM Claims have been amended in favor of Senior Claimant. No TM lode-claims staked over senior RR placer-claims have been amended.

United States Department of the Interior Bureau of Land Management

Receipt

DIV OF LANDS, MINRLS & ENERGY ONE N CENTRAL AVE PHOENIX, AZ 85004 -4427

No:

4250264

Phone: 602-417-9200 **Transaction #: 4365765**

AC782

ENTERED AUG 3 1 2018

CUSTOMER:

VPH LLC

36610 N 355TH AVE

Date of Transaction: 08/30/2018

WICKENBURG,AZ 85390-2092 US

LINE #	QTY	DESCRIPTION	REMARKS	UNIT PRICE	TOTAL
1.	1.00	LOCATABLE MINERALS / MINING CLAIMS- NOT NEW-UNADJUD,ONE AUTH NO. ONLY / MINING CLAIM MONEY RECEIVED CASES: AMC424817/\$7595.00	2019 MAINT (49)	- n/a -	7595.00
			TOTA	AL: \$	7,595.00

		PAYMENT INFORMATION		
1	AMOUNT:	7595.00	POSTMARKED:	N/A
	TYPE:	CHECK	RECEIVED:	08/30/2018
	CHECK NO:	1358		
		VPH LLC 36610 N 355TH AVE WICKENBURG AZ 85390-2092 US		•

REMARKS	

This receipt was generated by the automated BLM Collections and Billing System and is a paper representation of a portion of the official electronic record contained therein.

428309

MAINTENANCE FEE PAYMENT		PH	201	
Claimant Name: VPH LLC		OM	1 AUG	AR NR
Address: 36610 N 355TH Ave	BLM	><	2	SCE
City: Wickenburg State: AZ Zip: 85390-2092	Date Stamp	A	二	AT
Telephone: (928) 715 6213		212	T	OB
E-mail address: Wendy Chalker @ Vulture -g roup. com		9	?	7
Signature 18th Leaf		D	ω	

Management Check here if this is a change of address.

LINE NO.	AMC NUMBER	CLAIM/SITE NAME	COUNTY RECORDER DATA (If available)	TWP	RNG	SEC
1	424817	TMI	20160904639	6W	6N	36
2	424818	TM2	20160904640	6W	6N	36
3	424885	TM 3	20160904641	6W	61	36
4	424819	TM 4	20160904642	6W	6N	36
5	424820	TM5	2016090 4643	5W	6N	31
6	424821	TM6	20160904644	5W	6N	31
7	424822	TMT	20160904645	6W	6N	35
8	424823	TM8	20160904646	6W	6N	26 \$ 36
9	424824	TM9	20160904647	6W	6N	25:26
10	424825	TMIO	20160904648	6W	6N	25/36

List additional claims on Form MCF114.

Bureau of Land Management Arizona State Office www.blm.gov/az/ No. of Claims*:

Check No:

x \$155 =

Init.

Receipt No.: 395 054

For BLM Use Only

* \$155 per lode mining claim, mill site, or tunnel site; and \$155 for each 20 acres or portion thereof for each placer mining claim.

Form: MCF112 Revised July 2014

This form is available from the Arizona Geological Survey and may be reproduced.

AUG 2 8 2017



SUPPLEMENTAL ATTACHMENT

May be used with the following forms for listing additional mining claims: Check One.

- ☐ Affidavit of Performance of Annual Work
- Maintenance Fee Payment
- ☐ Notice of Intent to Hold Mining Claims
- ☐ Notice of Non-Liability for Labor and Materials Furnished
- ☐ Quit claim Deed

BLM Date Stamp		PHOENIX, ARI	2011 AUG 24	RECEIV SLM AZ STATI
	•	Ŕ	77	min.
	•	IZON	?	0 0 1 0 1

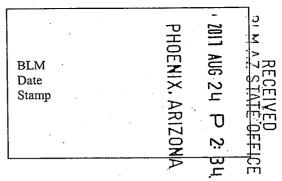
LINE NO.	AMC NUMBER	CLAIM/SITE NAME	COUNTY RECORDER DATA (If available)	TWP	A RNG [←]	SEC
11	424826	TM 11	20160904649	6W	64	<i>3</i> 6
12	424955	TM 12	20160904650	6W	6N	36
13	424956	TM 13	20160904651	6W	6N	36
14	424957	TM14	2016090 4652	6W	6N	25 f 36
15	424958	TM 15	20160904653	6W	6N	25
16	424959	TM 16	20160904727	6W	6N	25
17	424960	TM 17	20160904728	6W	6N	25
18	425055	TMIB	20160904729	6w	64	26
19	425056	TM 19	2016090 4730	6W	6N	26 ¢35
20	425057	TM 20	20160904731	6W	6N	35
21	425058	TM 21	20160904732	6W	611	35
22	425238	TM22	20160904733	6W	61	25
23	425239	TM 23	20160904734	6W	611	25
24	425240	TM 24	2016090 4735	6w	617	25
25	425241	TM 25	2016090 4736	6W	61)	25
26	428309	TM 26	20160904737	6W 5W	67 —	36 - 31
27	428310	TM 27	20160904738	GW 5W	6N <u>-</u>	- 36 - 31
28	428311	TM28	20160904739	5w	67	31
29	428312	TM 29	20160904740	5W	6 N	31

Form MCF114 Revised July 2014

SUPPLEMENTAL ATTACHMENT

May be used with the following forms for listing additional mining claims: Check One.

- ☐ Affidavit of Performance of Annual Work
- Maintenance Fee Payment
- ☐ Notice of Intent to Hold Mining Claims
- ☐ Notice of Non-Liability for Labor and Materials Furnished
 - Quit claim Deed



a Qu	it claim Deed	•			•	•
LİNE NO.	AMC NUMBER	CLAIM/SITE NAME	COUNTY RECORDER DATA (If available)	TWP	RNG	SEC
3ව	429,313	TM 30	20160904741	5W	6N	31
31	428314	TM31	20160904937	5W	61	31
32	428315	TM32	20160904938	5W	61	31
33	428316	TM 33	20160904939	5W	61	31
34	428317	TM 36	20160904940	5W	6N	31
35	428318	TM 37	20160904941	5W	6N	31
36	428319	TM 39	20160904942	6W	6N	36
37	428320	TM40	20160904943	6W	6N	35
38	428321	TM 42	20160904944	6W	61	35 ± 36
39	428322	TM 43	20160904945	6w	64	35 <i>§</i> 36
40	428323	TM 44	20160904946	6W	64	25,26
41	428324	TM 45	20160904947	6W	6N	25
42	428325	7M46	20160904948	6W	62	25 è 26
43	428326	TM 47	2016090 4949	6w	6N	26
44	428327	TM48	20160904950	6w	6N	25 \$ 26
45	428328	TM 49	20160904951	Ģω	64	25 - 26
46	428329	TM 50	20160904952	6w	GN	25
47	428330	TM51	20160904953	6W	6N.	25
48	428331	TM52	2016090 4954	SW	61	30 \$ 31

Form MCF114 Revised July 2014

SUPPLEMENTAL ATTACHMENT

May be used with the following forms for listing additional mining claims: Check One.


Affidavit of Performance of Annual Work

Maintenance Fee Payment

■ Notice of Intent to Hold Mining Claims

☐ Notice of Non-Liability for Labor and Materials Furnished

Quit claim Deed



				¥		
LINE NO.	AMC NUMBER	CLAIM/SITE NAME	COUNTY RECORDER DATA (If available)	. TWP	RNG	SEC
49	428332	TM 53	20160904955	5W	61	30:31
					·	
	·					
			·			
				·		
,						
			•			
		-			\	
			·			
						\ \ \
<u> </u>	_l	<u> </u>			L	L

Form MCF114 Revised July 2014

United States Department of the Interior Bureau of Land Management

Receipt

DIV OF LANDS, MINRLS & ENERGY ONE N CENTRAL AVE PHOENIX, AZ 85004 -4427 Phone: 602-417-9200

No:

3956547

Transaction #: 4066305

Date of Transaction: 08/24/2017

CUSTOMER:

VPH LLC

36610 N 355TH AVE

WICKENBURG, AZ 85390-2092 US

LINE #	QTY	DESCRIPTION	REMARKS	UNIT PRICE	TOTAL
1	1.00	1,011,2,, 01,12,200,,01,2,101,11,101,101,101,101,1	MAINT 2018/49	- n/a -	7595.00
			TOTA	AL: S'	7,595.00

		PAYMENT INFORMATION		•
1	AMOUNT:	7595.00	POSTMARKED:	N/A
	TYPE:	CHECK	RECEIVED:	08/24/2017
	CHECK NO:	1202		
	NAME:	VPH LLC		
		36610 N 355TH AVE WICKENBURG AZ 85390-2092 US		

·	REMARKS	

This receipt was generated by the automated BLM Collections and Billing System and is a paper representation of a portion of the official electronic record contained therein.

		0		[
MAINTENANCE FEE PAYMENT		Ö	5	-1
Claimant Name: VULTURE PEAK GOLD INC.		X	AUG 2	REC Z S I
Address: 3(do 10 N. 355 12 AVE	BLM	\geq	2	A
City: WICKEN BURG State: A7 Zip: 85390	Date Stamp	RIZ	\triangleright	SE CONTRACTOR OF THE PROPERTY
Telephone: 289-259-8765		2	• •	77
E-mail address: ROD. PRAT @ VALTURE PAKCOLD, COM		D	\Box	CFI
Signature:				
Check here if this is a change of address.				

LINE NO.	AMC NUMBER	CLAIM/SITE NAME	COUNTY RECORDER DATA (If available)	TWP	RNG	SEC
1	424817	TMI	2013-0937947	6N	6W	36
2	424818	TM2	2013 -0937948	GN	6w	36
3	424885	Tm 3	2013-0937949	6,0	low	36
4	424 819	TM 4	2013 - 0937 950	6N	6W	36
5	424820	TM5	2013 - 0937951	6N	600	36
6	424 821	TM6	2013-0937 952	LON	600	31
7	424922	TM7	2013-0937953	6N	600	36
8	424823	TM8	2013 - 0937 954	6N	6W	360
9	424824	TM9	2013 -0937 955	6N	low	35
10	424825	TMIO	2013 -0937 956	6N	600	36

List additional claims on Form MCF114.

(PAGE 10f4)

Bureau of Land Management Arizona State Office

No. of Claims*: $\frac{49}{2358}$ Init. $\frac{7595}{400}$

Receipt No.: 3/3690

For BLM Use Only

Form: MCF112 Revised July 2014

^{* \$155} per lode mining claim, mill site, or tunnel site; and \$155 for each 20 acres or portion thereof for each placer mining claim.

May be used with the following forms for listing additional mining claims:

Check One.

424959

425238

☐ Affidavit of Performance of Annual Work

Maintenance Fee Payment

☐ Notice of Intent to Hold Mining Claims

☐ Notice of Non-Liability for Labor and Materials Furnished

Quit claim Deed

BLM Date Stamp	∺H0ENIX, ARIZONA	2016 AUG 22 A 11: 37	BLM AZ STATE OFFICE

LINE NO.	AMC NUMBER	CLAIM/SITE NAME	COUNTY RECORDER DATA (If available)	TWP	RNG	SEC
11	424826	TMI	2013-0937957	6N	600	36
12	424955	Tm 12	2013-0937958	6N	iew	36
13	424956	TM 13	2013-0937959	6N	6w	36
14	424957	TMIY	2014-0365661	6N	600	25
15	424958	TM 15	2014-0365662	6N	6W	26
16	424959	TM16	2014-0365663	6N	600	25
17	424960	TM17	2014-0365264	6N	600	25
18	425055	TM 18	2013-0937964	6N	law	26
19	425056	TM 19	2013-0937965	6N	Low	35
,20	425057	TM20	2013-0937-966	62	Cow	35
21	425058	TM21	2013-0937967	6N	6W	35
22	425238	TM 22	2013-0937968	GN	low	25
23	425239	TM 23	2014-03657665	6N	600	25
24	425240	TMay	2014-0365666	6N	6W	25
25	425 241	TM 25	2014-0365667	6N	Law	25
26	42839	TM26	2014-0442627	6N	6W	36
27	428310	TM27	2014-0442628	6N	6W	36
28	428311	Tm 28	2014-0442629	6N	5W	.31
29	428312	TM29	2014-0442630	6N	5W	31

(PAGE 2044)

May be used with the following forms for listing additional mining claims: Check One.


☐ Affidavit of Performance of Annual Work

Maintenance Fee Payment

■ Notice of Intent to Hold Mining Claims

■ Notice of Non-Liability for Labor and Materials Furnished

Quit claim Deed



LINE NO.	AMC NUMBER	CLAIM/SITE NAME	COUNTY RECORDER DATA (If available)	TWP	RNG	SEC
30	428 313	Tm 30	204-0442631	6N	570	31
31	428 314	TM 31	2014-0442632	6N	5W	3(
32	428 315	Tm 32	2014-0442633	6 N	SW	31
33	428 316	TM 33	2014-0442634	6N	500	31
34	428 317	TM 36	2014-0442635	62	5W	31
35	428 318	Tm 37	2014-0442636	6N	5W	31
36	428 319	Tm 39	2015-0308864	6N	600	36
37	428320	Tm 40	2014-0442638	6N	6W	360
38	428 321	TM42	2014-0442639	6N	(ow	36
39	428 322	TM43	2014-0442640	6N	6W	36
40	428 323	TM 44	2014-0442641	6N	600	25
41	428324	TM 45	2014-0442642	6N	low	25
42	428 325	7m 46	2014-0442643	6N	COW	26
43	428326	TM47	2014-0442644	6 N	6W	26
44	48327	Tm48	2015-0308865	6N	6W	25
45	428 328	m49	2015-0308866	6N	6W	25
46	428 329	TM 50	2015-0308867	6N	6w	25
47	428 330	7M51	2015-0308868	6N	6W	25
48	428 331	TM 52	2014-0442649	6N	5W	30

(PAGE 3044)

May be used with the following forms for listing additional mining claims:

Check One.


☐ Affidavit of Performance of Annual Work

Maintenance Fee Payment

☐ Notice of Intent to Hold Mining Claims

■ Notice of Non-Liability for Labor and Materials Furnished

Quit claim Deed



LINE NO.	AMC NUMBER	CLAIM/SITE NAME	COUNTY RECORDER DATA (If available)	TWP	RNG	SEC
49	428 332		2014 - 0442650	6N	5W	30
		<u> </u>				
	`					
				·		
			<u> </u>			
						-

(PAGE 4 of 4)

United States Department of the Interior Bureau of Land Management

Receipt

DIV OF LANDS, MINRLS & ENERGY ONE N CENTRAL AVE PHOENIX, AZ 85004 -4427 Phone: 602-417-9200

No:

3636810

Transaction #: 3740677

Date of Transaction: 08/22/2016

CUSTOMER:

VULTURE PEAK GOLD INC

36610 N 355TH AVE


WICKENBURG, AZ 85390-2092 US

LINE #	QTY	DESCRIPTION	REMARKS	UNIT PRICE	TOTAL
1	1.00	110111211 01112000,011211011111111111111	MAINT 2017/49	- n/a -	7595.00
		•	TOT	AL: \$	7,595.00

PAYMENT INFORMATION								
1	AMOUNT:	7595.00	POSTMARKED:	N/A				
	TYPE:	CHECK	RECEIVED:	08/22/2016				
	CHECK NO:	822585						
		ARIZONA ESCROW AND FINANCIA 3333 E CAMELBACK RD STE 110 PHOENIX AZ 85018 US	AL CORP					

	DEMADES		
· ·	KEMAKKS	· · · · · · · · · · · · · · · · · · ·	·
[[
<u>{</u>	•	• :	

This receipt was generated by the automated BLM Collections and Billing System and is a paper representation of a portion of the official electronic record contained therein.



MAINTENANCE FEE PAYMENT

Claimant Name: Vulture Peak Gold Inc.

Address: 3660 N. 355th Avenue.

City: Wickenburg State: AZ Zip: 85390

Telephone: 289-259-8765

E-mail address: Rod. Drat O vulture peak gold. Com

Signature: Milled

Check here if this is a change of address.

BLM Date Stamp	PHOENIX, ARI	2015 AUG 31 P	RECEIVED
	701	2:	H
		chan	7

LINE NO.	AMC NUMBER	CLAIM/SITE NAME	COUNTY RECORDER DATA (If available)	TWP	RNG	SEC
1	424817	TmI	2013-0937947	lon	6W	36
2	424818	Tm2	2013-0937948	4n	Low	34
3	424885	Tm3	2013-0937949	Lon	6W	34
4	424819	Tm 4	2013-0937950	ba	60	36
5	424820	Tm 5	2013-0937951	Lan	Low	36
6	424821	TM 6	2013-0937952	611	5W	31
7	424822	7m 7	2613-0937953	601	60	36
8	424823	TM 8	2013-0937954	lon	6W	36
9	424824	Tm 9	2013-0937955	6n	6W	25
10	424825	7m 16	2013-0937956	61	lew	36

List additional claims on Form MCF114.

Cpage (of 4)

Bureau of Land Management Arizona State Office

www.blm.gov/az/

No. of Claims*: 49 x \$155 = 7595

Check No: 1143 Init.

Receipt No: 3387048

 * \$155 per lode mining claim, mill site, or tunnel site; and \$155 for each 20 acres or portion thereof for each placer mining claim.

Form: MCF112 Revised July 2014

This form is available from the Arizona Geological Survey and may be reproduced.

For BLM Use Only

for

May be used with the following forms for listing additional mining claims: Check One.

Affidavit of Performance of Annual Work

Maintenance Fee Payment

Notice of Intent to Hold Mining Claims

Notice of Non-Liability for Labor and Materials Furnished

Quit claim Deed

BLM Date Stamp	?HOENIX. ARIZ	2015 AUG 31 P
	70,	

RECEIVED

LINE NO.	AMC NUMBER	CLAIM/SITE NAME	COUNTY RECORDER DATA (If available)	TWP	RNG	SEC
//	424826	TMII	2013-0937957	6n	4 W	34
12.	424955	Tm 12	2013-0937958	6n	6W	36
13	424956	Tm 13	2613-0937959	6n	6W	36
14	424957.	Tm 14	2014-0365661	lon	6W	25
15	424958.	Tm 15	2014-0365662	67	6W	26
16	424959.	Tm 16	2014-0365663	bn	6W	25
17	424960.	TM 17	2014-0365664	6n	Lew	25
18	425055	Tm 18	2013-0937964	len.	6W	24
19	425056	Tm 19	2013-0937965	6n	6W	35
20	4asos7	TM20	2013-0937966	6n	bw	35
21	425058	7m 21	2013-0937967	6n	6W	35
22	425238	TM 22	2013-0937968	bn	bW	25
23	425239.	Tm a3	2014-0365665	6n	1eW	25
24	425240.	Tm 24	2014-0365666	Len	6W	25
25	4asa41.	Tm 25	2014-0365667	lon	leW	25
		7m26	204-0442627	6n	Lew	34
27	428310	Tm 27	2614-0442628	6n	6 W	36
28	428311	Tm 28	2014-0442629	·6n	5W	3/
29	428312	7m29	2014-0442430	lon	5ω	31

(page 2 of 4)

SUPPI	LEMENTAL AT	TTACHMENT			·		
additio Check Af Z M M No	nal mining clair One. fidavit of Perfo aintenance Fee otice of Intent to	rmance of Annual Work	als Furnished	BLM Date Stamp		ARGENIX, ARIZO	2015 AUG 31 P
LINE NO.	T	CLAIM/SITE NAME	COUNTY REC	ORDER	TWP	ZON ZO	2: Later 1
49	428332	7m 53	2614-64		lon	5W	30
						-	20
			i.				
·							
		·					
						· ·	
			·				
							
		·					
	·						
	Cpa	rge 4 of 4)	,	····	1	Form M Revised Jul	CF114 v 2014

This form is available from the Arizona Geological Survey and may be reproduced.

May be used with the following forms for listing additional mining claims: Check One.

Affidavit of Performance of Annual Work

Maintenance Fee Payment

Notice of Intent to Hold Mining Claims

Notice of Non-Liability for Labor and Materials Furnished

Quit claim Deed

BLM Date Stamp	PHOENIX, ARIZO	2015 AUG 31 P 2	SLM AZ STATE OFF
	!!A	=	- ::

	1			···		ے م
LINE NO.	AMC NUMBER	CLAIM/SITE NAME	COUNTY RECORDER DATA (If available)	TWP	RNG	SEC
30	428313	TM 30	2014-0442431	6n	5ω	3/
31	428314	Tm 31	2014-0442630	lon	5W	3/
32	428315	Tm 32	2014-0442633	601	5ω	31
33	428316	7m 33	2014-0442634	60	5W	31
34	428317	Tm 36	2014-0442635	611	5ω	31
35	428318	7m 37	2014-0442436	61	5ω	3/
36	428319.	m39	2015-0308864	6n	6W	36
37	428320	7m40	2014-0442638	GR	low	36
38	428321	Tm 42	2014-0442639	6n	Lew	36
39	428322	7m 43	2014-0442640	60	6w	34
40	428323	7m 44	2014-0442641	bn	6W	25
41	428324	Jm 45	2014-0442642	lon	6W	25
42	428325	Jm 46	2614-0442643	lon	ldu	26
43	428326	7m 47	2014-0442644	Lon	6W	26
44	428327.	Tm 48	2015-0308865	61	6W	25
45	428328	7m 49	2015-0308866	67	6W	25
46	428329	TM 50	2015-0308867	67	6W	25
47	428330	Tm 51	2015-0308868	67	6W	25
48	428331	7m 52	2014-0442649	6n	5ω	30
		2 - (1)			1	

(page 3 of 4)

United States Department of the Interior Bureau of Land Management LANDS/RECREATION & PLANNING ONE N CENTRAL AVE PHOENIX, AZ 85004 -2203 Phone: 602-417-9200

Receipt

No:

3382048


Transaction #: 3480355 Date of Transaction: 08/31/2015 CUSTOMER: VULTURE PEAK GOLD INC 3370 N HAYDEN RD STE 123-515 SCOTTSDALE,AZ 85251-6632 US

LINE #	QTY	DESCRIPTION	REMARKS	UNIT PRICE	TOTAL
1	1.00	LOCATABLE MINERALS / MINING CLAIMS-NOT NEW-UNADJUD,ONE AUTH NO. ONLY / MINING CLAIM MONEY RECEIVED CASES: AMC424817/\$7595.00	2016 MAINT/49	- n/a -	7595.00
TOTAL: \$7,59					7,595.00

	PAYMENT INFORMATION							
1	AMOUNT:	7595.00	POSTMARKED:	N/A				
	TYPE:	CHECK	RECEIVED:	08/31/2015				
	CHECK NO:	1143						
	· ·	VULTURE PEAK GOLD INC 36610 N 355TH AVENUE WICKENBURG AZ 85390-2092 US						

	=
REMARKS	
	7

This receipt was generated by the automated BLM Collections and Billing System and is a paper representation of a portion of the official electronic record contained therein.



MAINTENANCE FEE PAYMENT			- 6	
Claimant Name: Vulture Peak Gold Inc.		304	200-	A
Address: 3370 N. Hayden Rd Ste 123-515		2	5	REC
City: Scottsdale State: AZ Zip: 85251-6632 U.S	BLM Date	· >	22	CE
Telephone: <u>928671 0663</u>	Stamp	20	D	THE YE
E-mail address: MAZCAMIS @ Yahoo, com		102	Ö	유미
Signature: (49ent)		A		01
Check here if this is a change of address.			ω	LLI)

-						
LINE NO.	AMC NUMBER	CLAIM/SITE NAME	COUNTY RECORDER DATA (If available)	TWP	RNG	SEC
1	424817	TMI	2013-0937947	6N	6W	36
2	424818	TMZ	2013-0937948	611	6W	36
3	424885	TM3	2013 - 0937949	6N	6W	36
4	424819	TM4	2013-0937950	6N	6W	36
5	424820	TM5	2013-0937951	6N	6W	36
6	424821	TM6	2013-0937952	6N	5W	31
7	424822	TM7	2013-0937953	6N	6W	36
8	424823	LW8	2013-0937954	BN	6W	36
9	414824	TM9	2013-6937955	6N	bw	25
10	424825	TMIO	2013-6937956	6N	6W	36
			13/100	DN		20

List additional claims on Form MCF114.

Bureau of Land Management Arizona State Office www.blm.gov/az/

No. of Claims: 49


Check No:

Receipt No.: 3108958

For BLM Use Only

Form: MCF112 Revised July 2009





May be used with the following forms for listing additional mining claims:
Check One.

☐ Affidavit of Performance of Annual Work

Maintenance Fee Payment

☐ Notice of Intent to Hold Mining Claims

Notice of Non-Liability for Labor and Materials Furnished

		HG	1107	3
BLM		HOENIX	AUG	AR
Date	A 3 %	• €		S
Stamp		•	22	以ぼ
		ARIZ		HK.
		<u> </u>		00
			_	-
		5		_=

Sec. 2	*					
LINE NO.	AMC NUMBER	CLAIM/SITE NAME	COUNTY RECORDER DATA (If available)	TWP	RNG	SEC
11	424826	TMII	2013-0937957	6N	6W.	36
12	424 955	TM12	2013-0937958	6N	6W	36
13	424 956	TM13	2013-0937959	6N	6W	36
14	424957	TM14	2013-0937950	6N	6W:	25
15	424958	TM15	2013-093796)	6N	6W	25
16	424959	TM16	2013-0937962	6N	6W	25
17	424960		2013-0937963	6N	6W	25
18	425055	TM18	2013-0937964	6N	64	26
19	425056	TM19	2013-0937965	6N	bur	35
10	425057	TM20	2013-0937 966	6N	6W	35
21	425058	TM 21	2013-0937967	6 N	6W	35
22	425238	TM 22	2013-0937968	6N	6W	25
23	425 239	TM 23	2013-0937969	62	6W	75
24	425240	TM24	2013-0937970	6N	6W	25
25	425241	TM 25	2013-093797/	6N	6W	25
26	428309	TM26	2014-0442627	6 N	6W	36
27	428310	TM27	2014-0442628	6N	6W	36
18	428311	TM 28	2014-0442629	6N	5W	3/
, 29	428312	TM 29	2014-0442630	6N.	5W	3/
-						

May be used with the following forms for listing additional mining claims:
Check One.

☐ Affidavit of Performance of Annual Work

☐ Maintenance Fee Payment

☐ Notice of Intent to Hold Mining Claims

Notice of Non-Liability for Labor and Materials Furnished

BLM Date Stamp	HOENI	2014 AUG 22 A	RECEIVED AZ STATE OF
		5	ग .

				· •	<u> </u>	∵
LINE NO.	AMC NUMBER	CLAIM/SITE NAME	COUNTY RECORDER DATA (If available)	TWP	RNG	~SEO.
30	428313	TM30	2014-0442631	6N	5W	3/
31	428314	TM3/	2014-0442632	6N	5W	31.
32	428315	TM32	2014-0442633	GN	54	3/
33	4283/6	TM 33	2014-0442634	6N	5W	31
34	428317	TM36	2014-0442635	6N	5W	3/
35	428318	TM37	2014-0442636	6N	5W	31
36	428319	TM39	2014-0442637	6N.	6W	36
37	428320	TM 40	2014-0442638	6N	BW	36
38	428321	TM42	2014-0442639	62	BW	36
39	428322	TM 43	2014-0442640	610	6W	36
40	428323	TM 44	2014-0442641	6N	6W	25
41	428324	TM 45	2014-0442642	6N	6W	25
42	428325	TM 46	2014-0442643	6N	6W	26
43	428326	TM 47	2014-0442644	6N	6W	26
	428327	TM 48	2014-0442645	6N	6W	26
	428328	TM49	2014-0442646	bN	blu	26
	428327	TMSO	2014-0442647	6N	6W	25
	428330	TMS/	2014-0442648		6W	25
48	428331	TM 52	2014-0442649		5W	30



SUPPLEMENTAL ATTACHMENT					
· · · · · · · · · · · · · · · · · · ·		• •	웃	107	
May be used with the following forms for listing additional mining claims: Check One. Affidavit of Performance of Annual Work	BLM Date Stamp		OENIX.	1 AUG 22	TAZ STA
☐ Maintenance Fee Payment ☐ Notice of Intent to Hold Mining Claims ☐ Notice of Non-Liability for Labor and Materials Furnished			ARIZON	A Ģ	
		<u> </u>	>		Ω_

LINE NO.	AMC NUMBER	CLAIM/SITE NAME	COUNTY RECORDER DATA (If available)	TWP	RNG	SEC
49	428332	TM53	2014-0442650	6N	5W	30
				•		
						- · ·
. :		**************************************				
	•					
				· 1.		
·						
						•
	.					



United States Department of the Interior

Bureau of Land Management

Receipt

LANDS/RECREATION & PLANNING ONE N CENTRAL AVE

PHOENIX, AZ 85004 -2203 Phone: 602-417-9200

No:

3108958

Transaction #: 3200642

Date of Transaction: 08/22/2014

CUSTOMER:

VULTURE PEAK GOLD INC

3370 N HAYDEN RD

STE 123-515

SCOTTSDALE,AZ 85251-6632 US

LINE #	QTY	DESCRIPTION	REMARKS	UNIT PRICE	TOTAL
1	1.00	LOCATABLE MINERALS / MINING CLAIMS- NOT NEW-UNADJUD,ONE AUTH NO. ONLY / MINING CLAIM MONEY RECEIVED CASES: AMC424817/\$7595.00	MAINT (49) 2015	- n/a -	7595.00
			TOTA	L: \$7	7,595.00

		DAMA (E) YE STORY		
		PAYMENT INFORMATION		
NOTE: I	tems will appear on	credit card statement as "Bureau of Land	Mgmt CO".	
1	AMOUNT:	7595.00	POSTMARKED:	N/A
	TYPE:	CREDIT CARD	RECEIVED:	
	NAME:	VULTURE PEAK GOLD INC 3370 N HAYDEN RD STE 123-515 SCOTTSDALE AZ 85251-6632 US		
	CARD NO:	XXXXXXXXXXX5982	AUTH CODE:	212271
	NAME ON CARD:	MICHAEL R SMITH		
	EXPIRES:	12/2016		
	SIGNATURE:			

REMARKS	

This receipt was generated by the automated BLM Collections and Billing System and is a paper representation of a portion of the official electronic record contained therein.

NOTICE!!

These documents have been scanned!

Do not place un-scanned documents beneath this notice! Do not remove this notice from this file!

> GPO Jacket No. 560-102 Print Order 61540 Rise Business Services, LLC Job=AZ15 5/10/2019



Box Number = AZ15036



Claim Begin-End: AMC425238-AMC425241

6 Location Notices-Amendments and Supporting Documents



NING CLAIM STATUS RL DRT

DATA	MTP Checked by 10/25/13
ENTERED 11/5/2013	GEO Checked by
LEAD SERIAL NUMBER AMC 4252	38 thru AMC 425241
# OF CLAIMS & TYPE	CHARGES
# LODE	Location Fee @ $$34 = 130
# PLACER	Processing Fee @ \$15 = \$ 60 80
# ASSOCIATION PLACER	Maintenance Fee @ $$140 = $
# MILL SITE	Overage (+) \$
# TUNNEL SITE	Shortage (-) \$
	Other Fees \$
	TOTAL \$ 7560 776
TOTAL CLAIM ACREAGE?	
# OF LOCATORS?/	
Over-the-Counter (X) Mail ()	TIMELY FILED? Yes () No ()
T R	SEC 25
	SEC
A	SEC
	SUBJ TO PL 359: Yes () No (χ)
WILDERNESS AREA: No (X) Yes ()
	SHRA Lands? N/A () Yes () No ()
RECONVEYED MINERALS ON BLM LANDS RECONVEYED MINERALS MINE	QUIRE OPENING ORDERS FROM 1944 TO 1993 N/A ()
	ALLY VOID () PVT MINERALS () WITHDRAWN LANDS ()
Claimant acknowledges that portions of th	e following claims(s) site(s) may be void or voidable.
Printed Name of Claimant	Signature of Claimant
****** FII	NAL ADJUDICATION ****************
DATE V/2	oly Initials AT

Revised July 2005

When recorded return to: Vulture Peak Gold Inc. 3370 N. Hayden Rd., Ste. 123-515 Scottsdale, AZ 85251

LOCATION NOTICE FOR LODE MINING CLAIM		P	7013 OCT	i i
NOTICE IS HEREBY GIVEN that theBLM		0	T 25	ECE AZ ST
lode mining claim has been located	Date Stamp	HOENIX,	5 D	AFE
by Vulture Peak Gold Inc. whose current mailing		AZ	Ö	OFF
address is 3370 N. Hayden Rd., Ste. 123-515			42	FFICE
Scottsdale, AZ 85251				
The general course of this claim isN 11 degree E	and it is situated in	Mari	сора	
County, Arizona. This claim is1500 feet in length and	600 feet in w	idth. Th	nis claim	runs
from the location monument on which this location notice is posted app	proximately10	feet	in a	
S11degreeW direction to the south end line and 1490 feet in	a N 11 degree E direc	tion to t	the	
north end line. This claim is marked by six monuments, one at end line of the claim.	t each corner and or	e at the	e center	of each
The location monument on which this notice is posted is situated within	Section 25,	Towns	hip 6	-
N , Range 6 W , Gila Salt River Base and Meridian, Ari	zona and this claim	encomp	oasses p	ortions
of the following quarter section (s), section (s), Township (s) and Rang	e (s)		A The Street Const. Colored to	
NW 1/4 and SW 1/2 of Section 25, Township 6N, Rar	nge 6W	e cere december commence or design analysis of design and design a		
Gila Salt River Base and Meridian, Arizona.				
The locality of this claim with reference to some natural object or perma	anent monument an	d additi	onal info	rmation
(if any) concerning its locality are as follows: 1 mile N of Vulture Mine	е			
DATED AND POSTED on the ground this 26th day of September 1 OCATOR (c) Wulture Book Cold Inc. Michael B. Smith (Accept)				
LOCATOR (s) Vulture Peak Gold Inc., Michael R. Smith (Agent)				
	Managen of the control of the contro		Form MO	CF100



Section 26 TEN, REW	Section 25,7	-6N, R6W		
	25 X		Lode X Pla	cer()
	3 00 21	577-6	Section 31 L TEN, RSW	
mile	NEW	NE		AHCU252
	sw	SE	BLM. AZ STATE 2013 OCT 25 PHOENIX	G G
	Section 3 TEN, REW	6	OFFICE AZ	**************************************
1. The above map depicts the	, Range	00 feet mining claim, 6 W, Gila a	which is located in Section (s) and Salt River Base and Merid	ian,
3. The bearings and distances in o	legrees and feet between	en claim comers are	as depicted on the map	.

Form MCF100e Revised July 2005

	Correctus	LMIEKE
	Cars	JUN 27 2014
When recorded return to: Vuiture Peak Gold Inc. 3370 N. Hayden Rd., Ste. 123-515 Amendment A Scottsdale, AZ 85251	MC 425	23.9(8) HE W 23
NOTICE IS HEREBY GIVEN that the TM 23 lode mining claim has been located by Vulture Peak Gold'inc. whose current mailing	BLM Date Stamp	RECEIVED AZ STATE OFFICE NAY 21 P 1: 41 ENIX. ARIZONA
address is 3370 N. Hayden Rd., Ste. 123-515		
Scottsdale, AZ 85251		tterienno
The general course of this claim is NIOE	and it is situated	
County, Arizona. This claim is 1500 feet in length and 459	to 600 feet in	n width. This claim runs
from the location monument on which this location notice is posted ap 10'511°W to Send, then 300'N79°W to Send, then 300'N79°W to Send, then 600'579°E 359.8'S10°W to crnr, then 263.7'S7 then 527.5'S 0°44'18" E 10 SE Corner the South Ems Center This claim is marked by six monuments, one at each corner and one The location monument on which this notice is posted is situated with N, Range 6 W, Gila Salt River Base and Meridian, A of the following quarter section (s), section M. Township (s) and Range SW 144 SE 14 of section	to NE control of the	9.3 N/1/0E TO ach end line of the claim. Township 6 aim encompasses portions 4 4 NE 1/4 4
DATED AND FOOTED ON the ground and	manert monumen	ulture / line
LOCATOR (s) Vulture Peak Gold Inc., Michael R. Smith (Agent)	and the state of t	Form MCF100 Revised July 2005

Section 26 TEN, R GW	Section 25, 76N, R6W	Amendment AMC 425239 263' N 73.50 E
1 mile	W19°W 457"	Section 30 TGN, R5W 528, S0.75° W 2011 MAY 21 P 1: 41
Section 35 TEN, REW	SW SE	Section 31 TON, RSW
1. The above map depicts the	N Range 6 W, G	im, which is located in Section (a) ita and Salt River Base and Meridian,
post	on monuments used are as follows: 5	are as depicted on the map Form MCF160a Revised July 2005

When recorded return to: Vulture Peak Gold Inc. 3370 N. Hayden Rd., Ste. 123-515 Scottsdale, AZ 85251

				~		
	LOCATION NOTICE FOR LODE MINING CLAIM		-0		3	
	NOTICE IS HEREBY GIVEN that theTM23	BLM	PHOENIX, AZ	100	REC	
	lode mining claim has been located	Date Stamp	×	25	STAT	
	by Vulture Peak Gold Inc. whose current mailing		A	D		
	address is 3370 N. Hayden Rd., Ste. 123-515		14	10: 42	FFICE	
	Scottsdale, AZ 85251					
	The general course of this claim isN 11 degree E	and it is situate	ed in _ N	1aricopa	1	
	County, Arizona. This claim is1500 feet in length and	600 fee	et in width	n. This c	laim runs	
	from the location monument on which this location notice is posted app	proximately	10	feet in a		
	S11degreeW direction to the south end line and 1490 feet in	a N 11 degree E	direction	to the		
	north end line. This claim is marked by six monuments, one at	t each corner a	ind one a	t the cer	nter of each	
	end line of the claim.					
	The location monument on which this notice is posted is situated within	Section 25	, To	wnship	_6	
	N , Range 6 W , Gila Salt River Base and Meridian, Ari	zona and this o	claim enc	ompass	es portions	
	of the following quarter section (s), section (s), Township (s) and Rang	e (s)				
	NW 1/4 and NE 1/4 and SW 1/4 and SE 1/4 of Section 2	25, Township 6	6N, Range 6W			
	Gila Salt River Base and Meridian, Arizona.					
	The locality of this claim with reference to some natural object or perma	anent monume	nt and ac	ditional	information	
	(if any) concerning its locality are as follows: 1 mile N of Vulture Mine	е			MATTER STATE OF THE STATE OF TH	
	DATED AND POSTED on the ground this 26th day of Septe	mber , 20	13			
	LOCATOR (s) Vulture Peak Gold Inc., Michael R. Smith (Agent)					
on: May	cent was filed 21,2014. To			Revised	n MCF100 1 July 2005	
CURRECT T	This form is available from the Arizona Department of Mines	& Mineral Res	ources an	d may be	reproduced.	
	TMM	ERE	1			



Section 26 TEN, R EW	Section 25,7	6M, R6W		
	N79°W		Section	
1 mile	NW SW	N# SE	TGN, PHOENIX. AZ	A II C II 2 5 2 3 9 B.L.M. AZ STATE OFFICE 2013 OCT 25 A IO: 42
1. The above map depicts the		000 feet mining claim.	which is locate	d in Section (s) Base and Meridian,
2. The type of corner and location post 3. The bearings and distances in	ity, Arizona. monuments used are	as follows: 5'/a	ng 2"x	2" wood

Form MCF109a Revised July 2005

	Colla	JUN 27 2014
When recorded return to: Vulture Peak Gold Inc. 3370 N. Hayden Rd., Ste. 123-515 Amend ment Ar Scottsdale, AZ 85251	MC 4252	BY: 16 40
NOTICE IS HEREBY GIVEN that the	BLM Date Stamp	RECEIVED M AZ STATE OF FICE III WAY 21 P 1: 40 PHOENIX. ARIZONA
Scottsdale, AZ 85251 The general course of this claim is	and it is situated in	Maricopa width. This claim runs
from the location monument on which this location notice is posted app 10'N11°E to N end cutr, then 300'57, 549.5' S11°W TO Comer, then 673.4' S7: then 859.8' N11°E To the NW corner TO N END Center.	3° 37' 50' W	00 379° E
This claim is marked by six monuments, one at each corner and one The location monument on which this notice is posted is situated with N , Range N , Gita Salt River Base and Meridian, A of the following quarter section (s), section N , Township N and Range N	rizona and this claim	encompasses portions
Gila Salt River Base and Meridian, Arizona. The locality of this claim with reference to some natural object or perm (if any) concerning its locality are as follows: 3/4 m/e NED DATED AND POSTED on the ground this 26 th day of 5 to 1/2 LOCATOR (s) Vulture Peak Gold Inc., Michael R. Smith (Agent)	nanept monument a	nd additional information
LOCATOR (S) VURLITE PEAK GOID HIG. MICHER N. STINIT (ASSAULT)		Form MCF100 Revised July 2005

TGN, R GW 579°E	AMC 425240
600 	Lode N Placer() Section 30 TGN, RSW
Section 35 SW SE TON, ROW	BLM-AZ STATE OFFICE CON RECEIVED PHOENIX. ARIZONA
Section 36 TEN, REW Scale: 1"= 2000 feet	À
75, Township 6 N, Range 6 W, Gila Maricopa County, Arizona	which is located in Section (sc) and Salt River Base and Meridian,

When recorded return to: Vulture Peak Gold Inc. 3370 N. Hayden Rd., Ste. 123-515 Scottsdale, AZ 85251

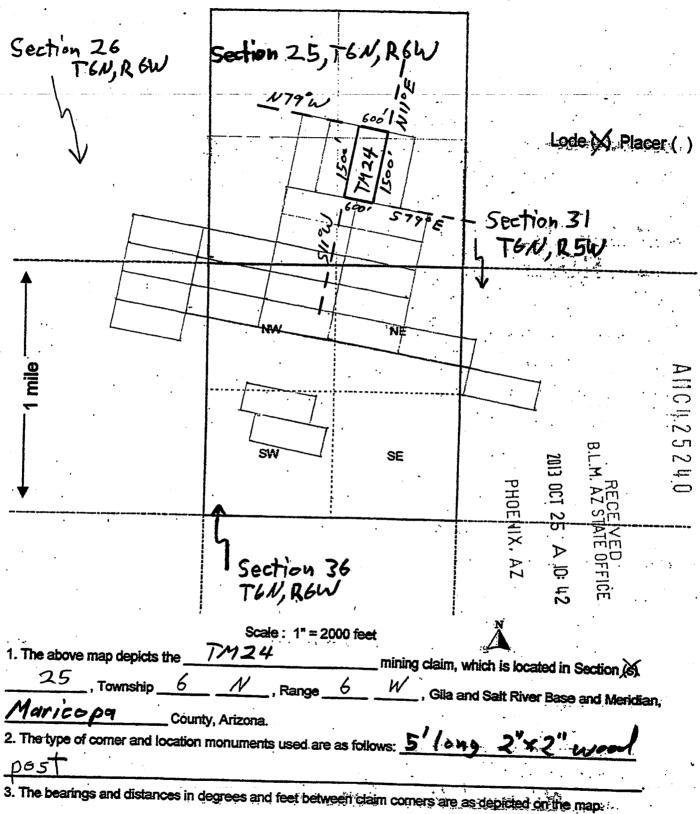
LOCATION NOTICE FOR LODE MINING CLAIM	20 3			
NOTICE IS HEREBY GIVEN that theTM24	BLM	PHC	001	. AZ
lode mining claim has been located	Date Stamp	OCT 25 /	CEI	
by Vulture Peak Gold Inc. whose current mailing		×	\triangleright	THO O
address is 3370 N. Hayden Rd., Ste. 123-515	Z	Ö	7	
Scottsdale, AZ 85251	μ 2		42	CE
The general course of this claim isN 11 degree E	and it is situated	in Mari	сора	
County, Arizona. This claim is1500 feet in length and6				m runs
from the location monument on which this location notice is posted app				
S11degreeW direction to the south end line and 1490 feet in a				
north end line. This claim is marked by six monuments, one at end line of the claim. The location monument on which this notice is posted is situated within	Section 25	, Towns	ship 6	
N , Range 6 W , Gila Salt River Base and Meridian, Ariz				
of the following quarter section (s), section (s), Township (s) and Range				
NE 1/4 and SE 1/4 of Section 25, Township 6N, Ran	ge 6W			TO THE STAND PROPOSED BY VIOLENCE PROPOSED AND THE
Gila Salt River Base and Meridian, Arizona.				
The locality of this claim with reference to some natural object or perma	nent monument	and additi	onal inf	ormation
(if any) concerning its locality are as follows: 1 mile N of Vulture Mine	<u> </u>			
DATED AND POSTED on the ground this <u>26th</u> day of <u>Septen</u>	nber , 20 <u>13</u>	•		
LOCATOR (s) Vulture Peak Gold Inc., Michael R. Smith (Agent)				
dment was filed			Form M	ICF100

An Amen

ON: May 21,2014, To

correct the LLD. Pa

This form is available from the Arizona Department of Mines & Mineral Resources and may be reproduced.



Form MCF100a Revised July 2005

When recorded return to:

Vulture Peak Gold Inc.

3370 N. Hayden Rd., Ste. 123-515 Amendment AMC 4252 4/

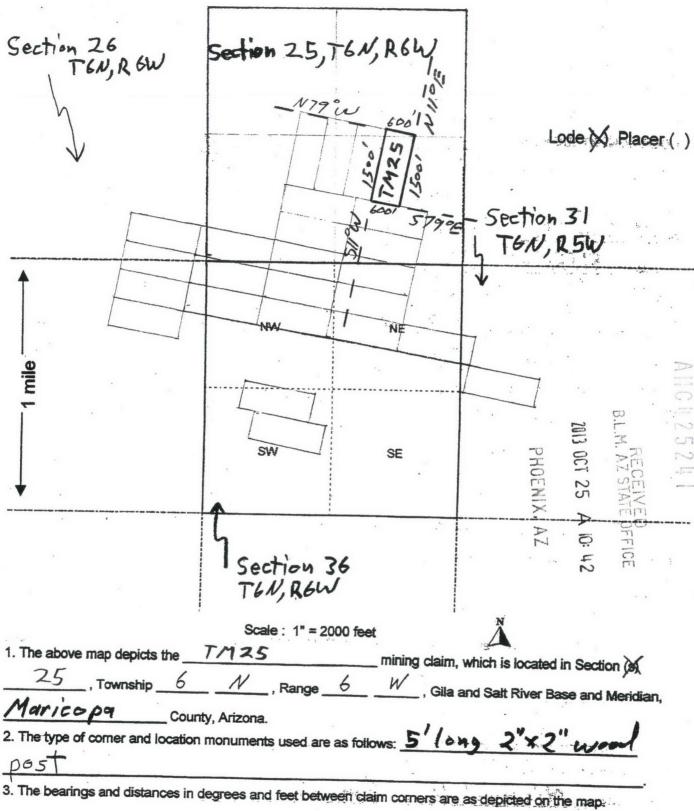
Scottsdale, AZ 85251 Scottsdale, AZ 85251 LOCATION NOTICE FOR LODE MINNING CLAIM NOTICE IS HEREBY GIVEN that the TM 25 BLM Date lode mining claim has been located Stamp whose current mailing by Vulture Peak Gold'inc. address is 3370 N. Hayden Rd., Ste. 123-515 Scottsdale, AZ 85251 and it is situated in __Maricopa County, Arizona. This claim is 550'-1500' feet in length and 600' feet in width. This claim runs from the location monument on which this location notice is posted approximately NII°E to Nend cutr, then 300'579°E to NEC then 1500 511°W to ever, then 59' 5790E To the NW Corner, This claim is marked by six monuments, one at each corner and one at the center of each end line of the claim. The location monument on which this notice is posted is situated within Section 25 , Gila Salt River Base and Meridian, Arizona and this claim encompasses portions of the following quarter section (s), section (s), Township (s) and Range (s) SE 1/4 of section 25 Gila Salt River Base and Meridian, Arizona. The locality of this claim with reference to some natural object or permanent monument and additional information (if any) concerning its locality are as follows: 3/4 m, /e DATED AND POSTED on the ground this 27 LOCATOR (s) Vulture Peak Gold Inc., Michael R. Smith (Agent) Form MCF100 Revised July 2005

Section 26 TEN, R EW	S79°E 600'N 88 5734	7. T(NOSW
Section 35 TON, ROW 1. The above map depicts the	N, Range 6 W,	Section 31 TGN, R5W laim, which is located in Section (s) Gila and Salt River Base and Meridian,

When recorded return to: Vulture Peak Gold Inc. 3370 N. Hayden Rd., Ste. 123-515 Scottsdale, AZ 85251

LOCATION NOTICE FOR LODE MINING CLAIM		2013	3
NOTICE IS HEREBY GIVEN that theTM25	BLM	PHO PHO	REI
lode mining claim has been located	Date Stamp	OCT 25 A	STA
by Vulture Peak Gold Inc. whose current mailing		×. >	TED TED
address is 3370 N. Hayden Rd., Ste. 123-515		N 10: 42	ann-may.
Scottsdale, AZ 85251			М
The general course of this claim isN 11 degree E	and it is situated in	Maricopa	ı
County, Arizona. This claim is1500 feet in length and6	feet in w	vidth. This cl	aim runs
from the location monument on which this location notice is posted appr	roximately10	feet in a	
S11degreeW direction to the south end line and 1490 feet in a	N 11 degree E direc	tion to the	
north end line. This claim is marked by six monuments, one at	each corner and or	ne at the cer	nter of each
end line of the claim.			
The location monument on which this notice is posted is situated within	Section 25,	Township _	6
N , Range 6 W , Gila Salt River Base and Meridian, Ariz	ona and this claim	encompass	es portions
of the following quarter section (s), section (s), Township (s) and Range	e (s)		
NE 1/4 and SE 1/4 of Section 25, Township 6N, Ran-	ge 6W		
Gila Salt River Base and Meridian, Arizona.			
The locality of this claim with reference to some natural object or perma	nent monument and	d additional	information
(if any) concerning its locality are as follows: 1 mile N of Vulture Mine			
DATED AND POSTED on the ground this 27th day of Septem	nber , 20 <u>13</u> .		The second secon
LOCATOR (s) Vulture Peak Gold Inc., Michael R. Smith (Agent)	•		
An Amendment was filed		Form	MCF100
on: May 21, 2014, To correct			July 2005
the LLD, PB			





Form MCF100a Revised July 2005

DEPARTMENT OF INTERIOR
BUREAU OF LAND MANAGEMENT

RUN DATE:

10/25/2013 Page 1 of 1

Input Parameters for Geographic Report with Land

System Id = CR

Admin State = AZ

Geo State =

Casetype Begins With

Case Disp Txt = AUTHORIZED, CANCELLED, EXPIRED, PENDING, REJECTED, RELINQUISHED, VOID, WITHDRAWN

Mer Twp Rng = 14 0060N 0060W

Section = 025, 999

Mtrs =

Commodity =

Commodity Txt =

Pending Org =

Pend Org Decode =

Total Rows Returned:

3

RUN TIME:

Adm State:

11:30 AM

ΑZ

UNITED STATES DEPARTMENT OF INTERIOR **BUREAU OF LAND MANAGEMENT**

GEOGRAPHIC REPORT WITH LAND

Sorted by Meridian Township Range

Serial Number:

AZA 031779

Total Case Acres:

1.000

Suff Subdivision Sect Sur Typ Sur Num Casetype Case Disp 14 0060N 0060W

025 293200 **AUTHORIZED ALIQ**

Serial Number:

AZA 035150

Total Case Acres:

1.000

Sur Num Suff Subdivision Sur Typ Casetype Case Disp 14 0060N 0060W Sect

293200

PENDING

025 FF

025

PORTION OF;

ALL;

Serial Number:

AZA 035947

Total Case Acres:

1,046.240

Sur Typ Sur Num Suff Subdivision Sect Casetype 14 0060N 0060W Case Disp

240006

PENDING

ALIQ

SESE;

10/25/2013

RUN DATE:

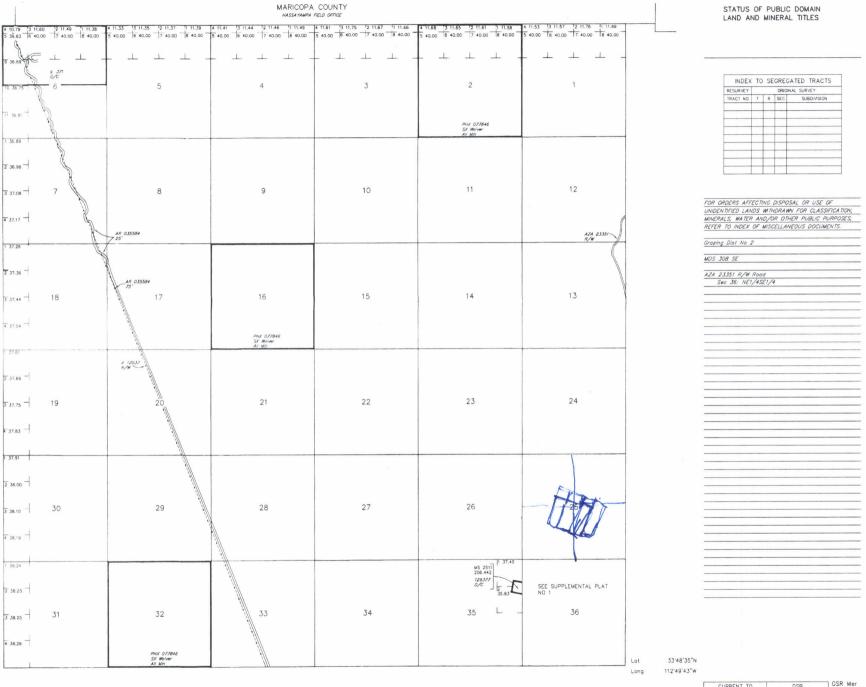
Page 1 of 1

Act Pend

Act Pend

Act Pend

TOWNSHIP 6 NORTH RANGE 6 WEST OF THE GILA AND SALT RIVER MERIDIAN, ARIZONA



SCALE in chains 0 5 0 10 20 30 60 WARNING STATEMENT
This plot is the Bureau's Record of Title, and should be used only as a graphic display of the township survey data. Records hereon do not reflect title changes which may have been effected by lateral movements of lives or other budies of vater. Refer to the codasteral surveys for official survey information.

CURRENT TO DSB GSR Mer

4-24-2009 PV T 6 N

R 6 W